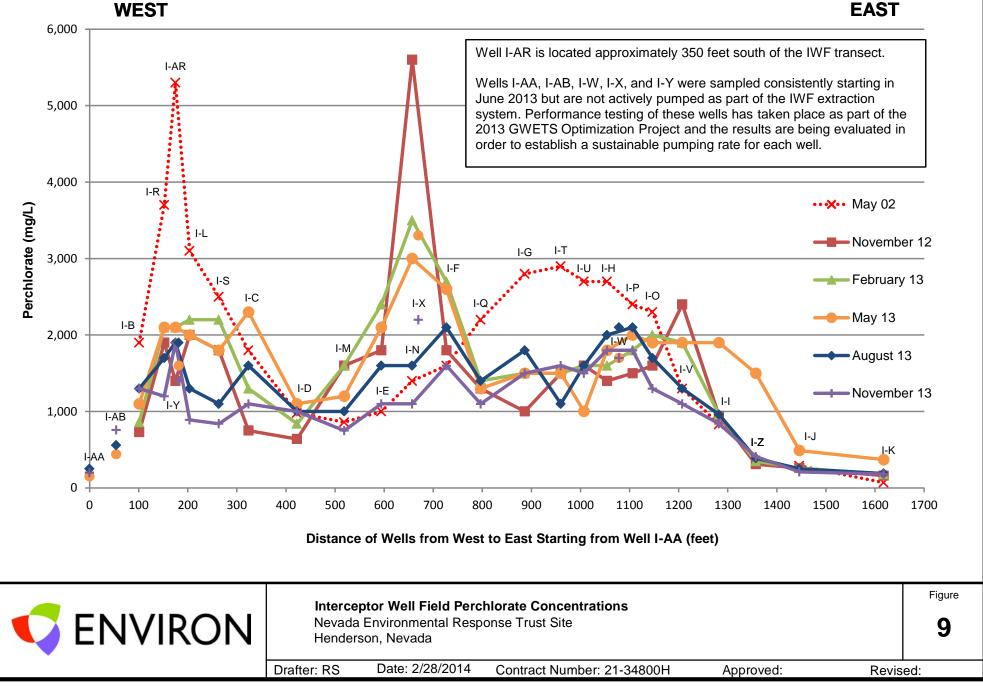
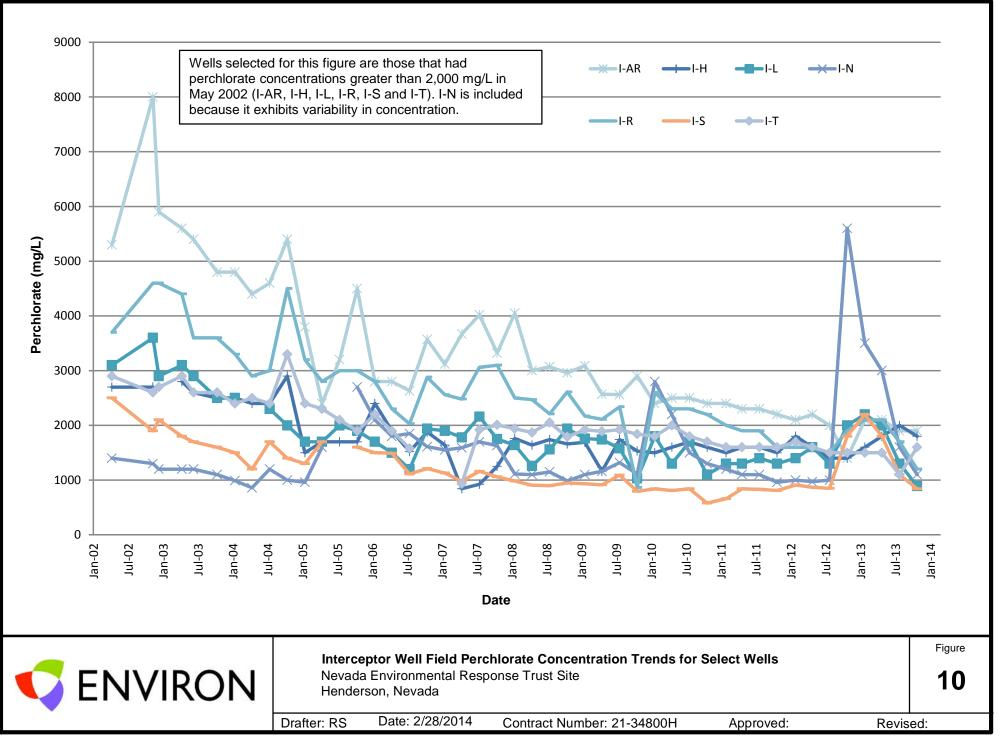
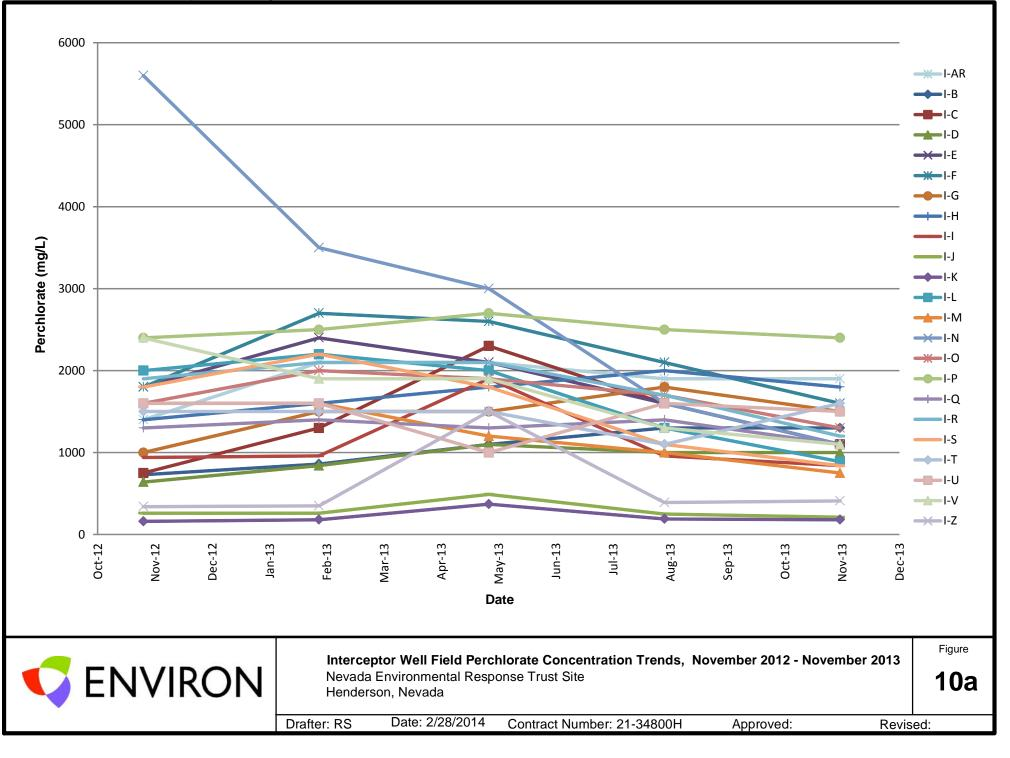


EAST

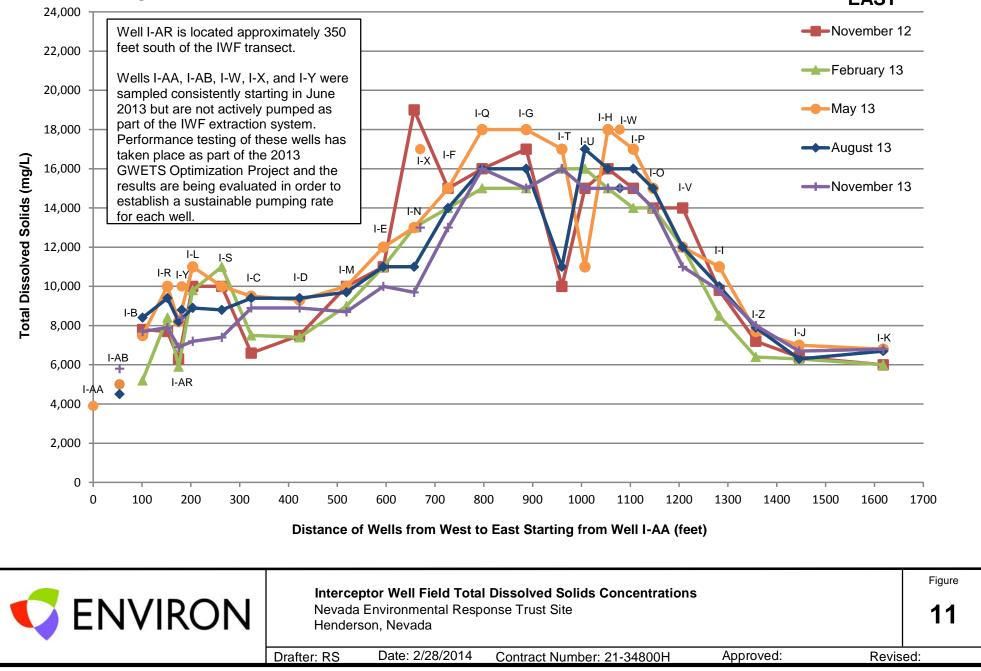


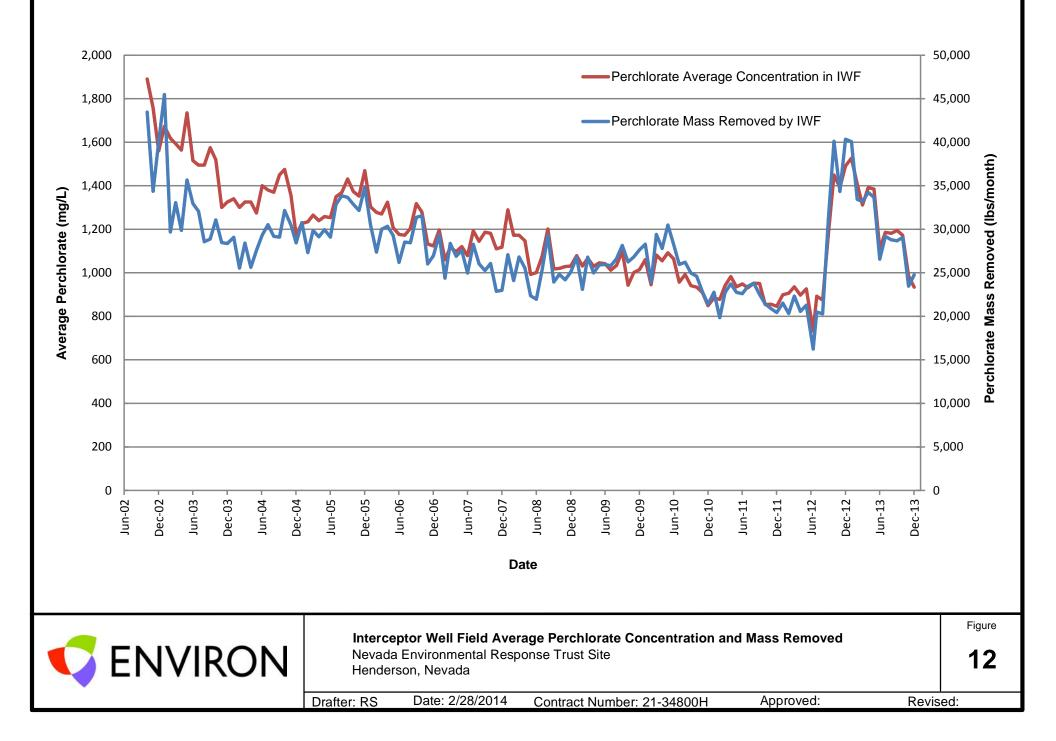


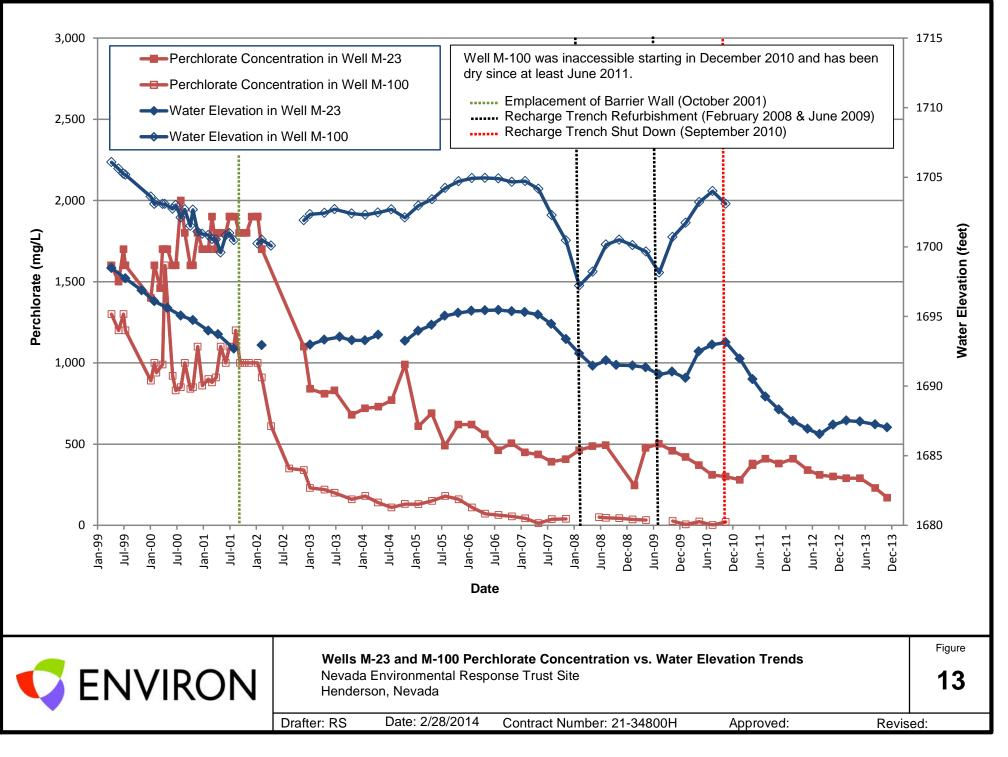


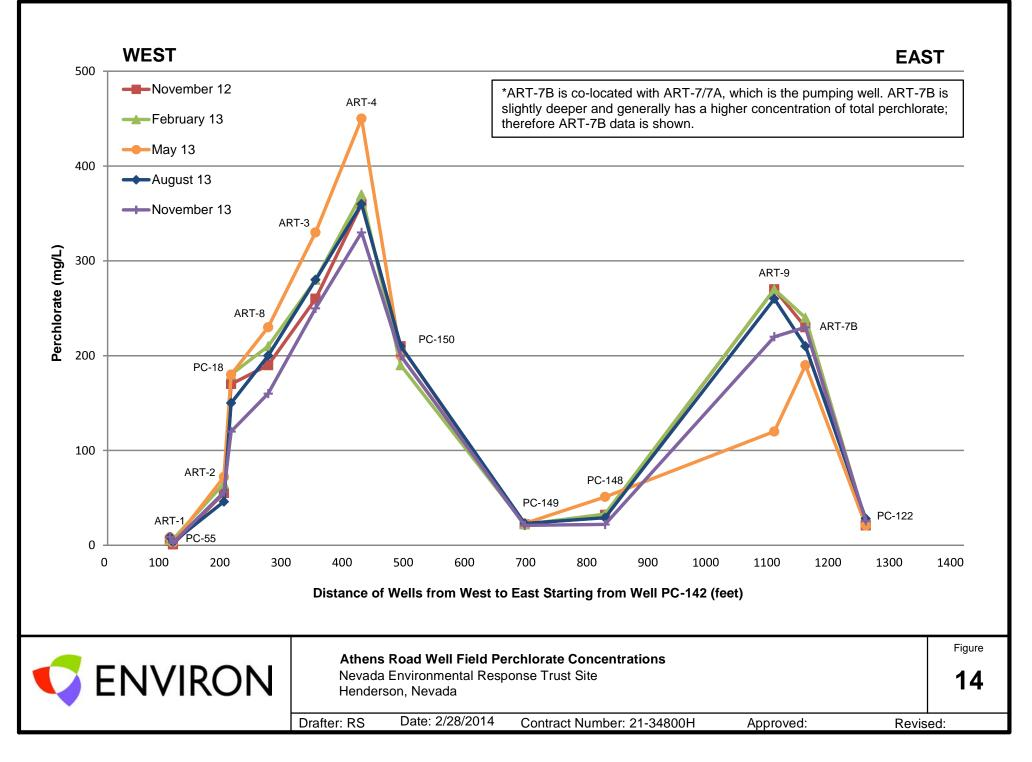
WEST

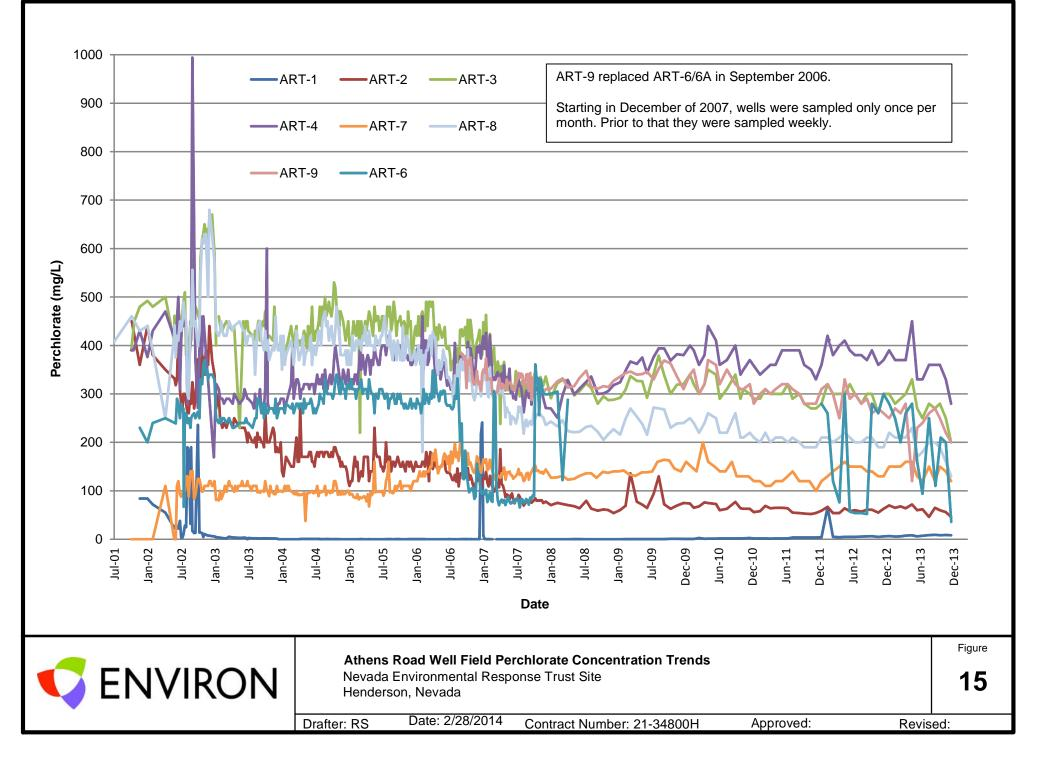
EAST

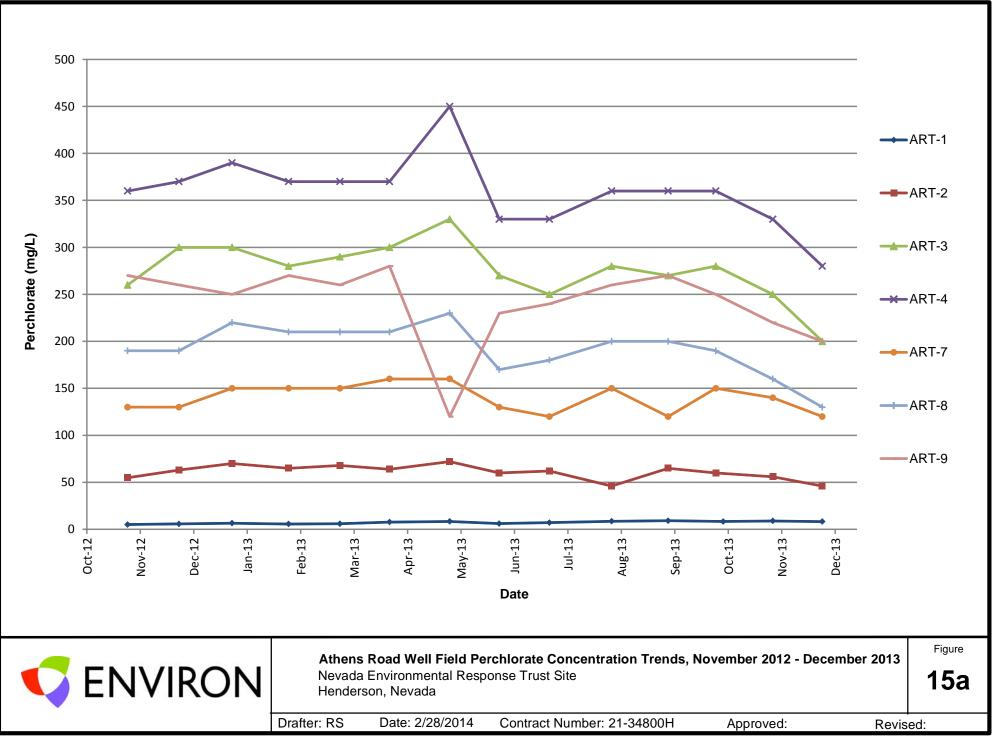


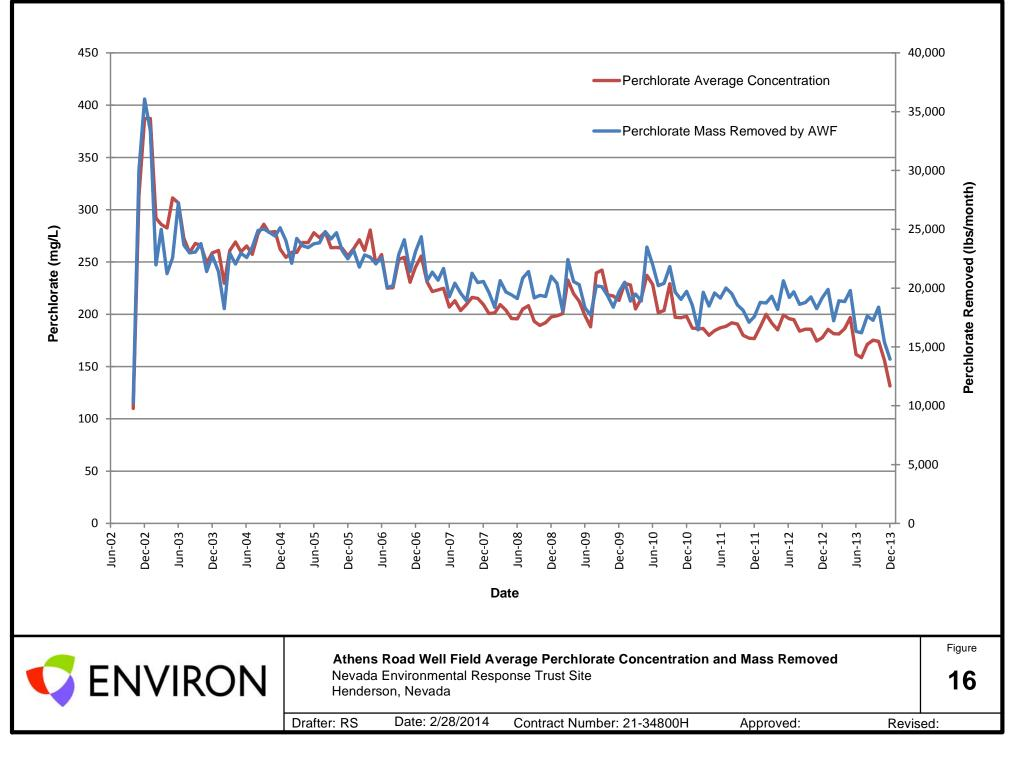


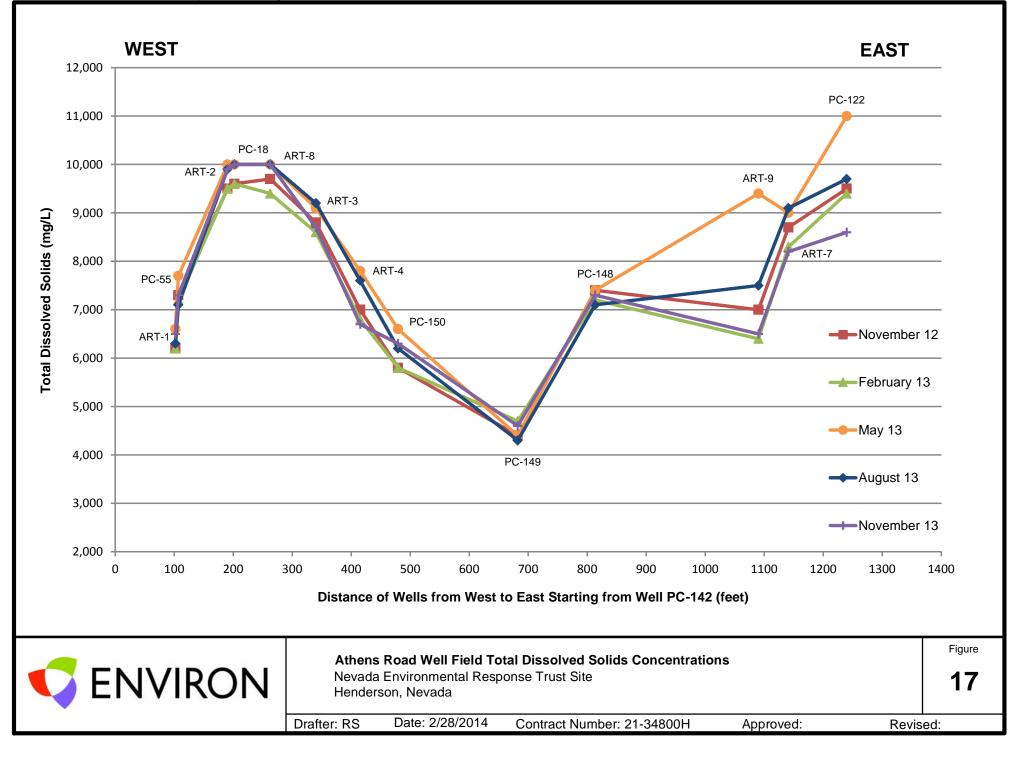




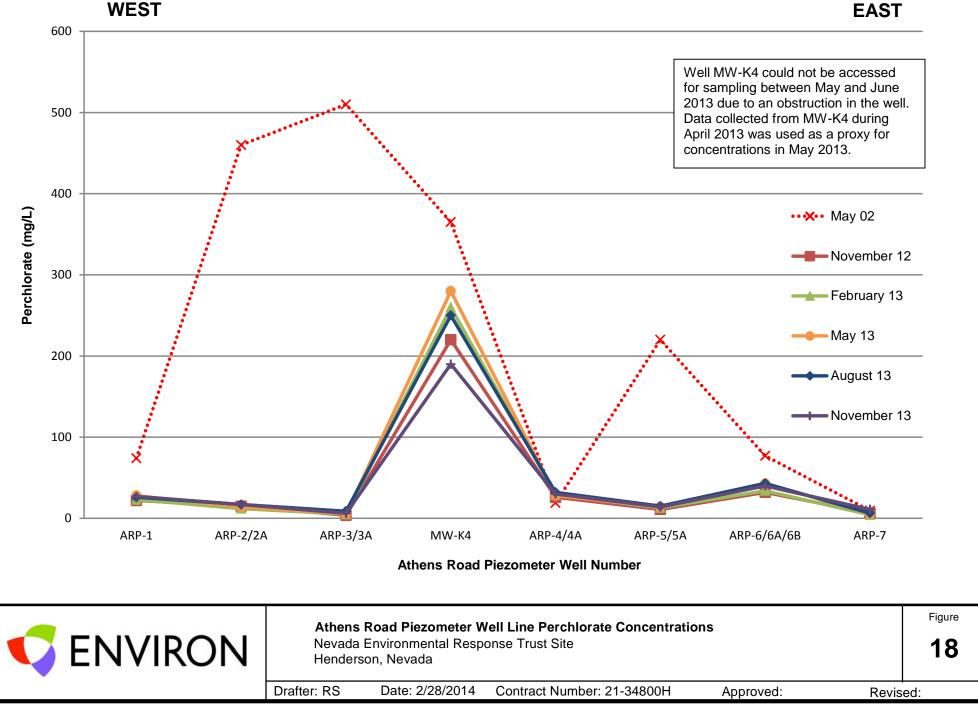


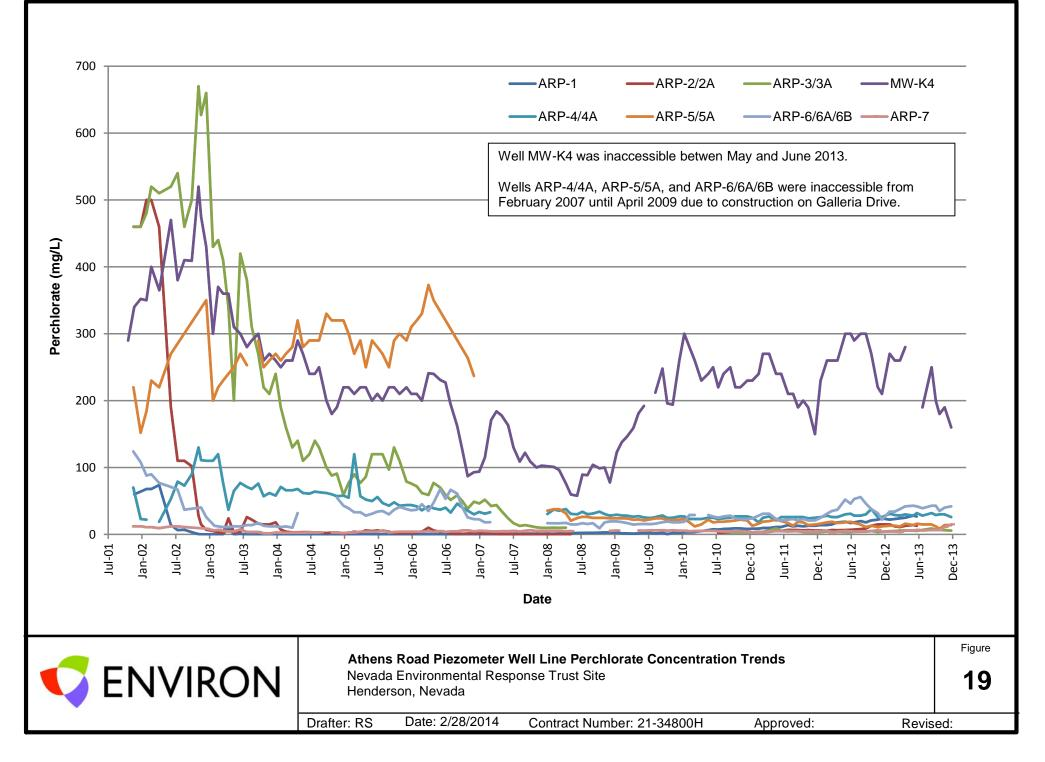


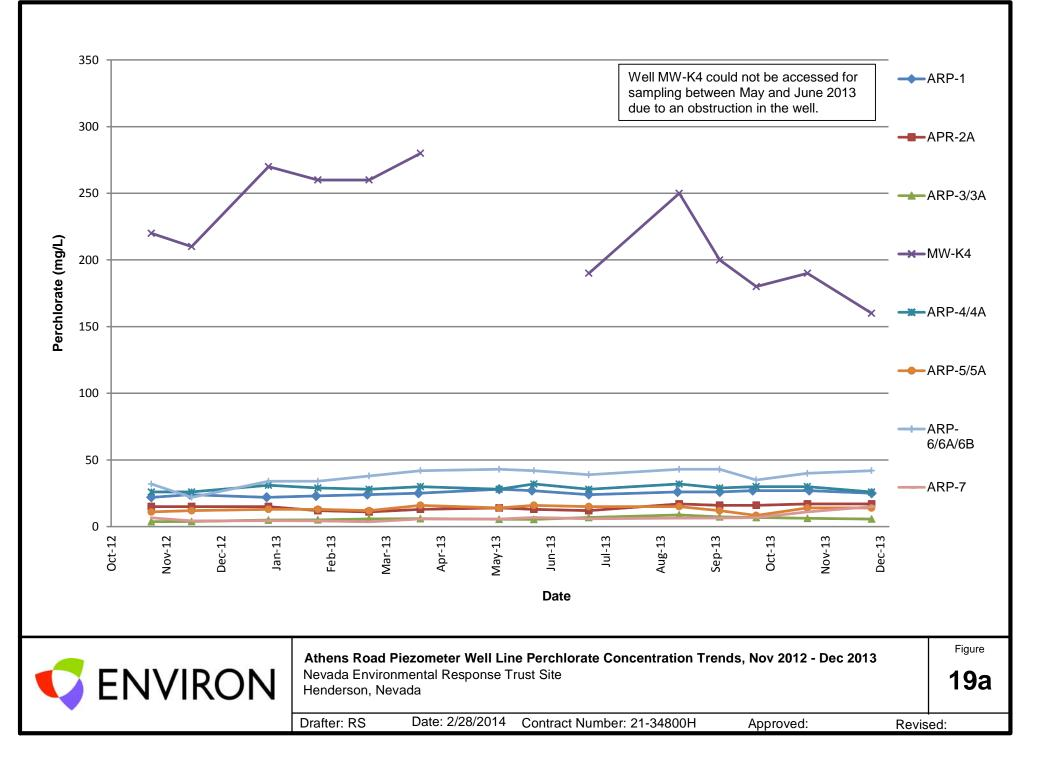


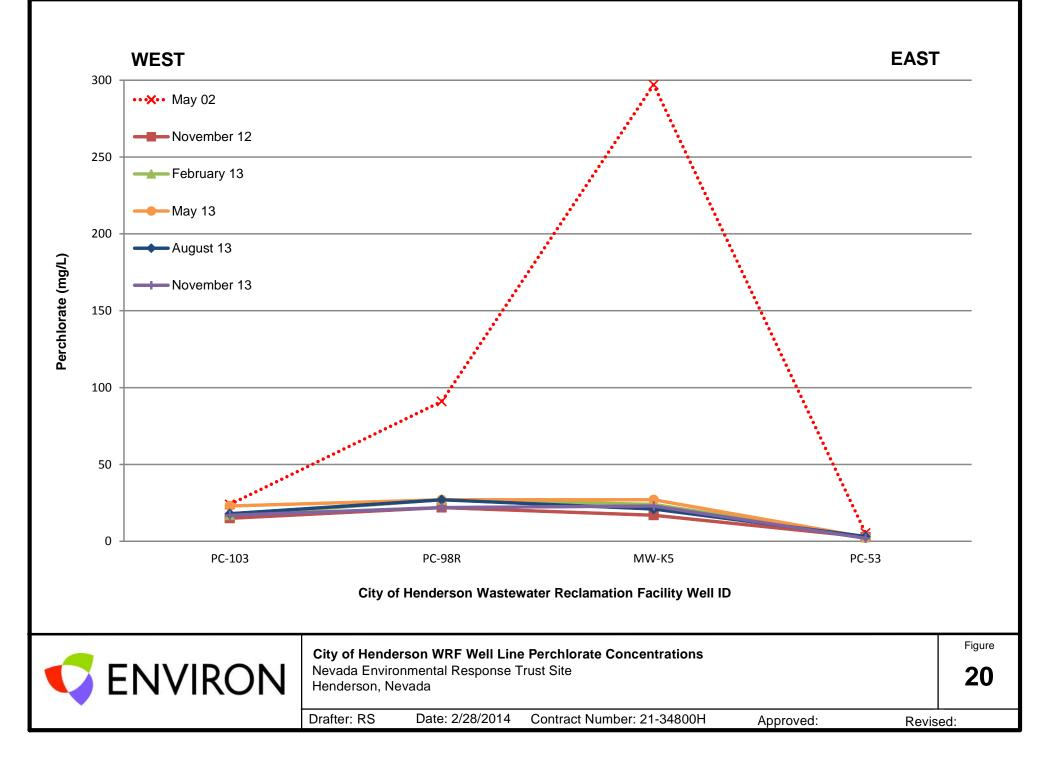


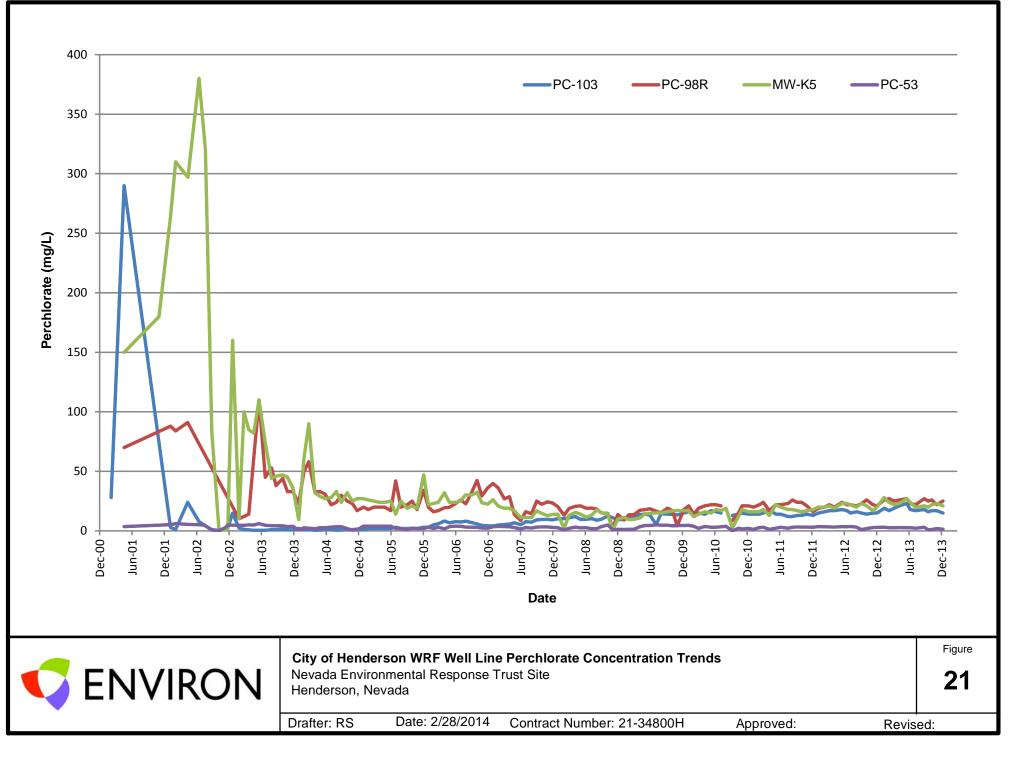
EAST

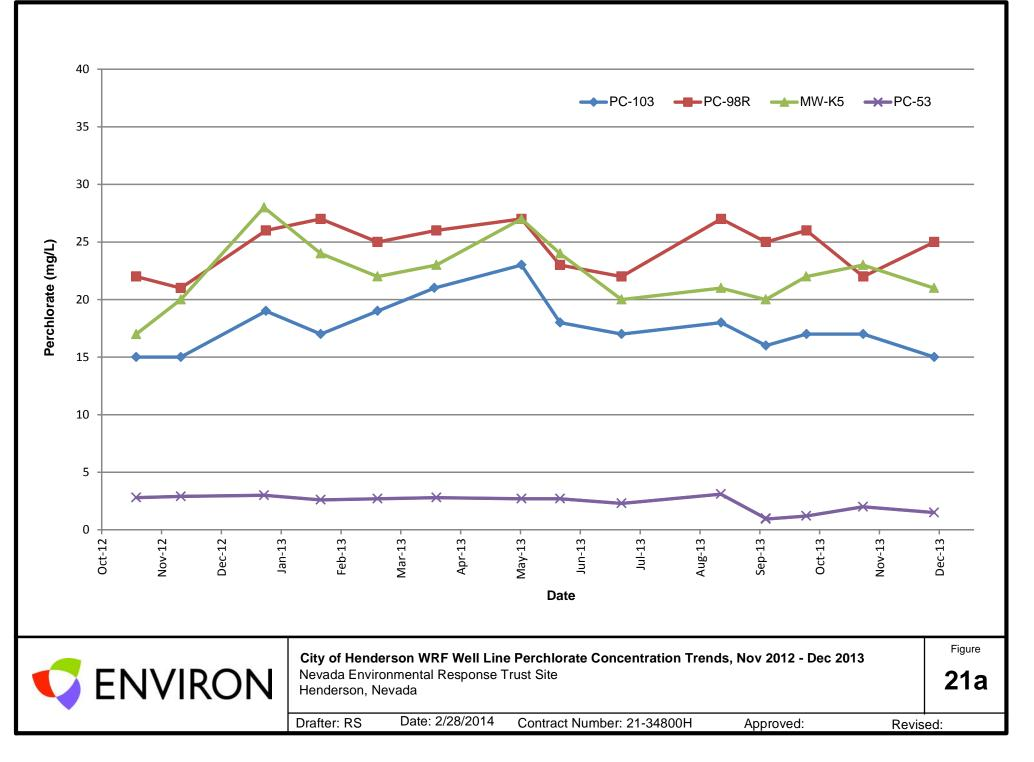


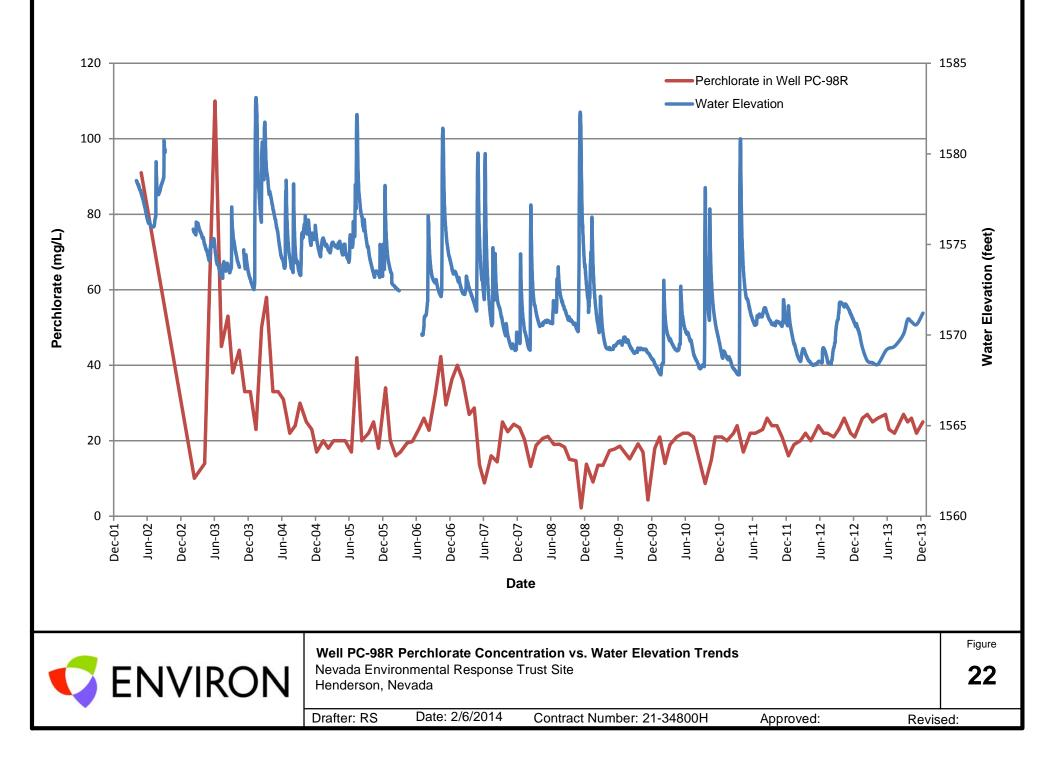


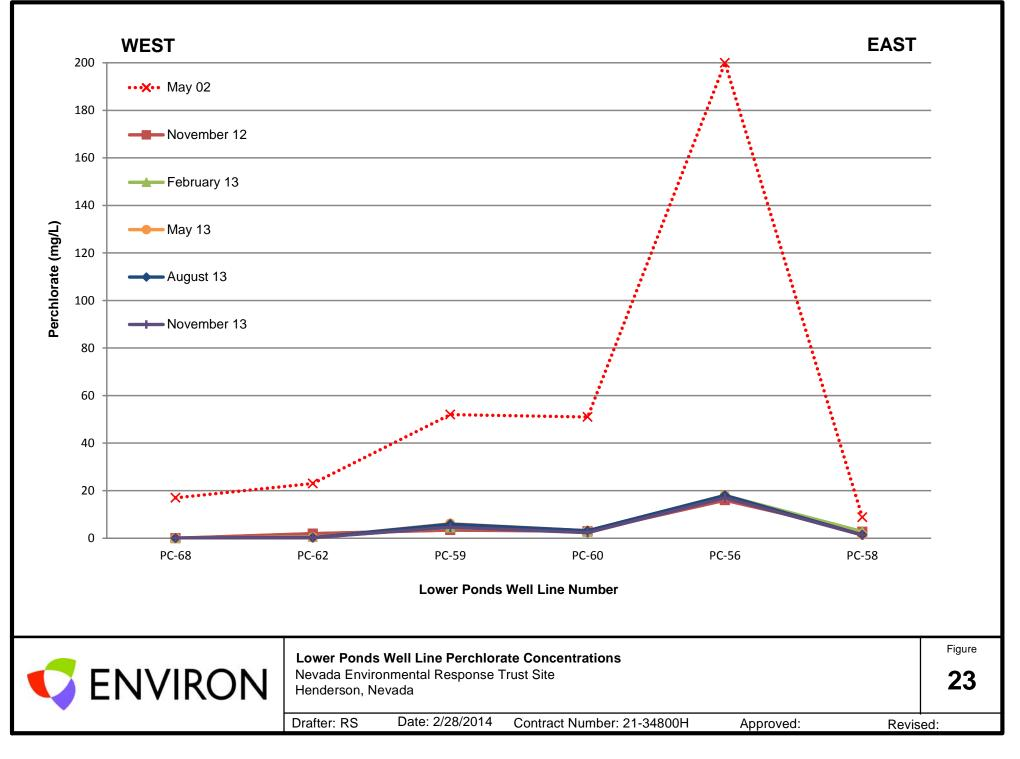


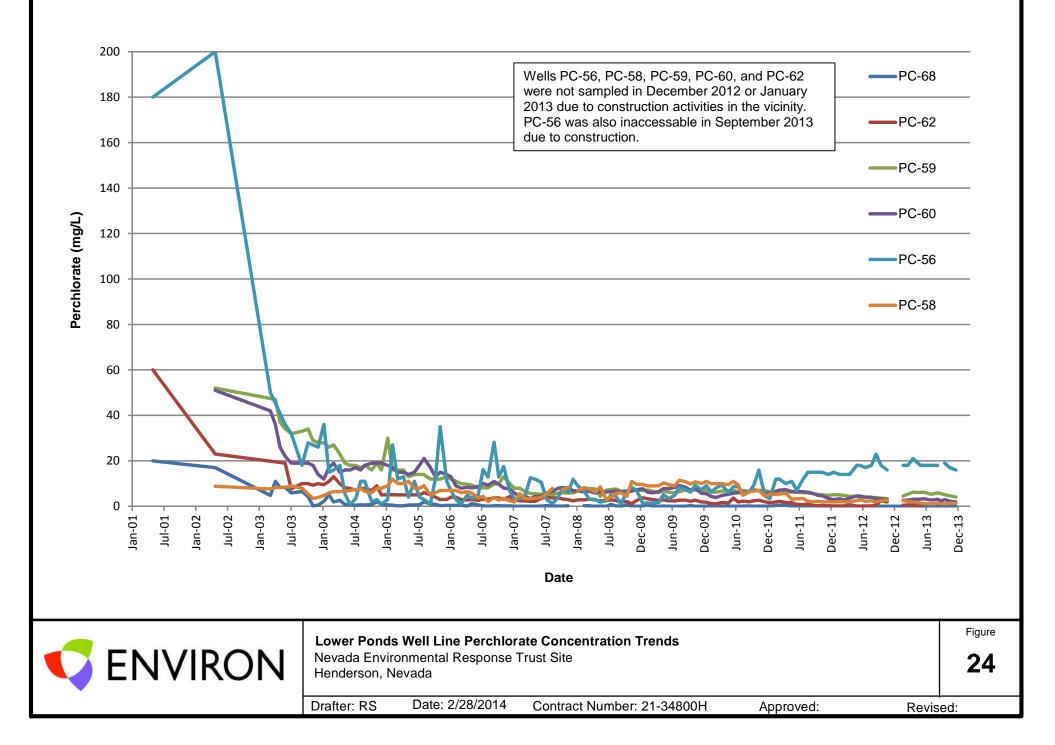


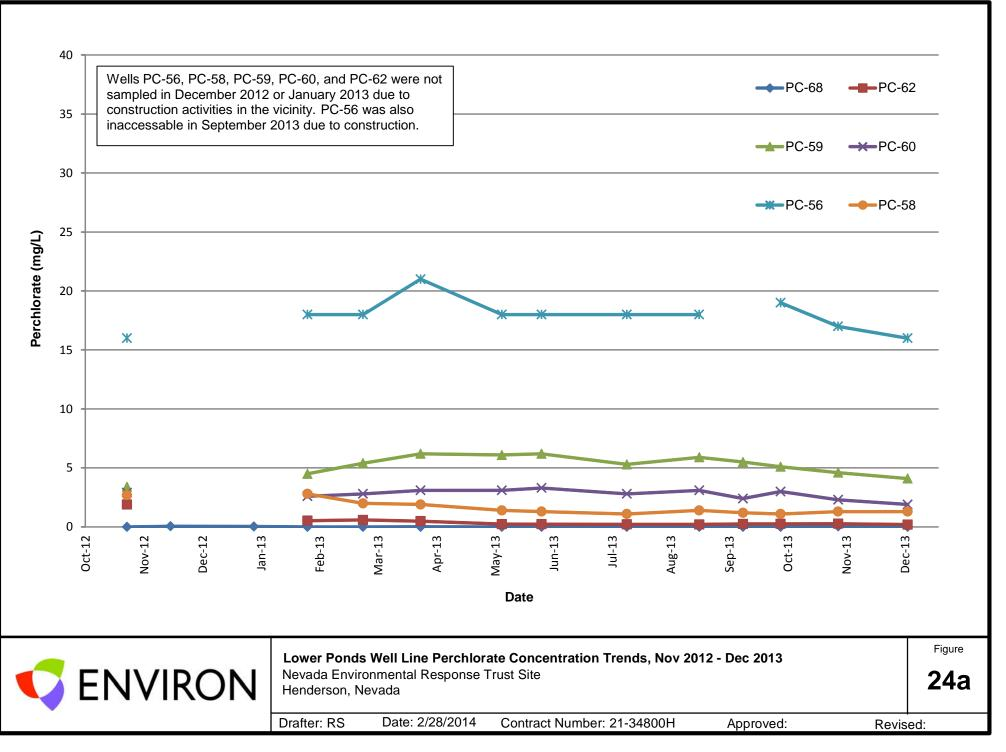


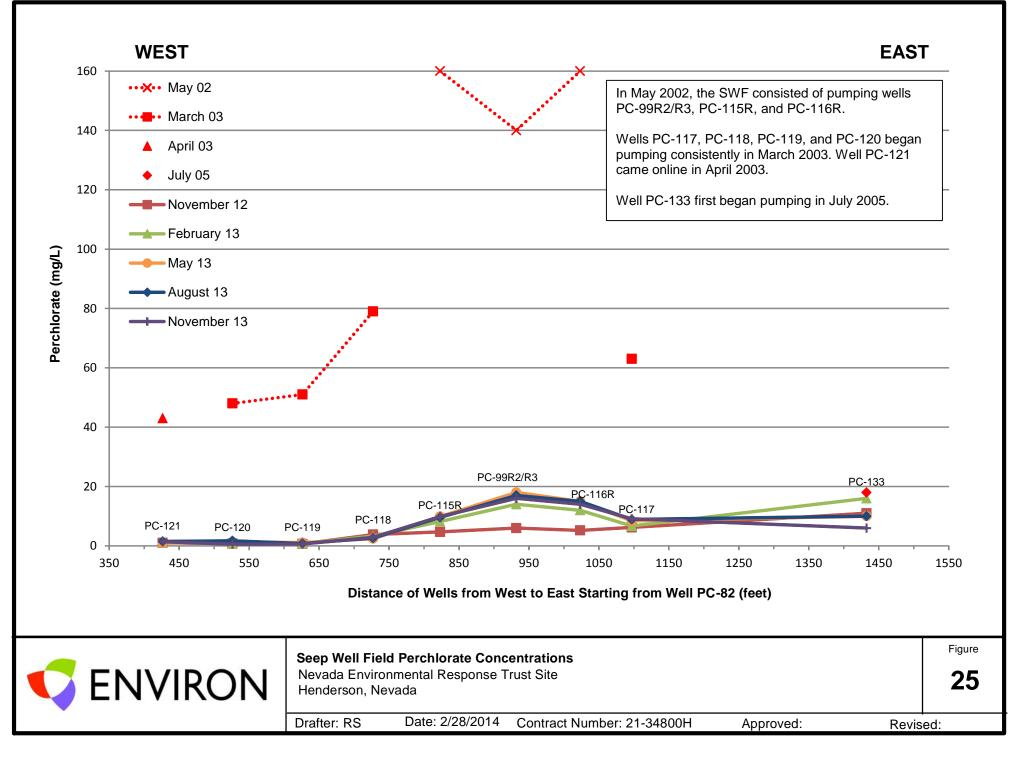















Figure

26



50

25

0

Jan-02

Jul-02

Jan-03

Jul-03

Dec-03

Jun-04

Seep Well Field Perchlorate Concentration Trends Nevada Environmental Response Trust Site

Dec-06

Henderson, Nevada

Jun-05

Dec-04

Dec-05

Jun-06

Drafter: RS Date: 2/28/2014 Contract Number: 21-34800H

Dec-08

Jun-09

Dec-09

Jun-10

Dec-10

Jun-11

Dec-11

Jun-12

Dec-12

Jun-08

Dec-07

Date

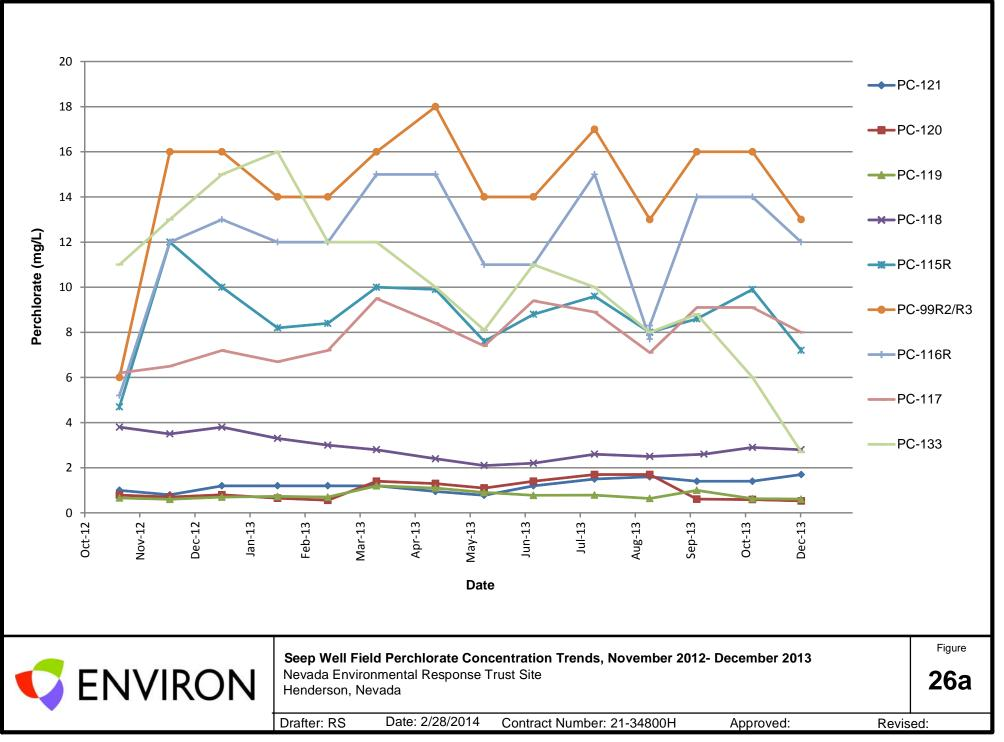
Jun-07

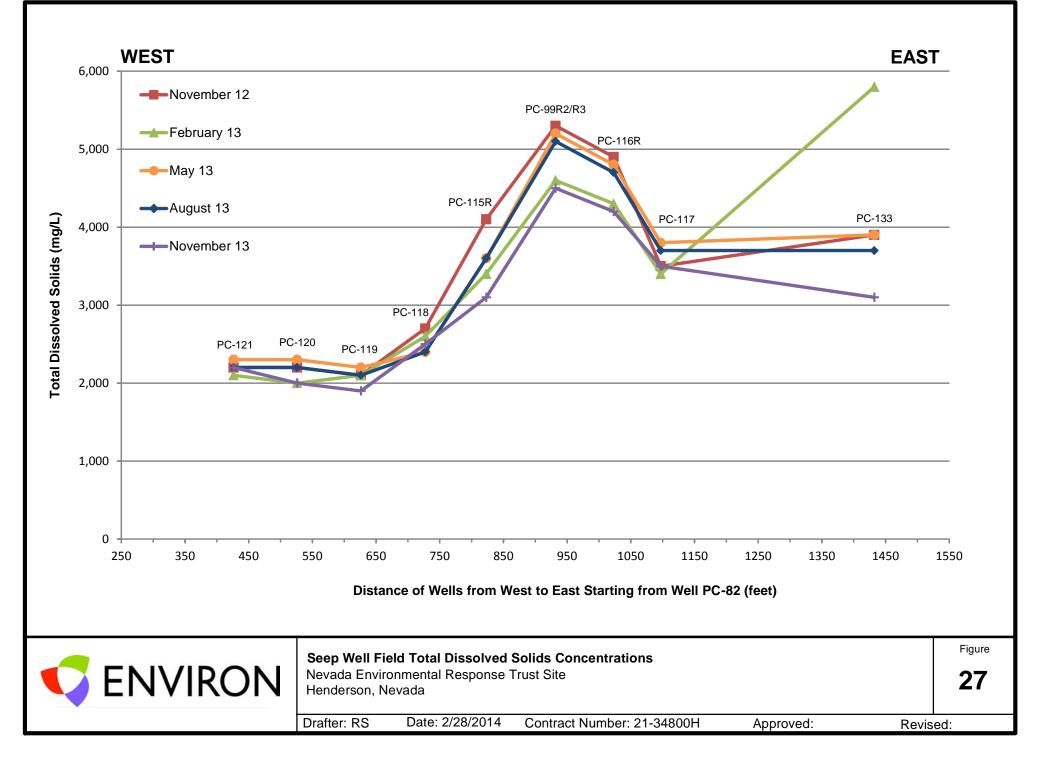
Approved:

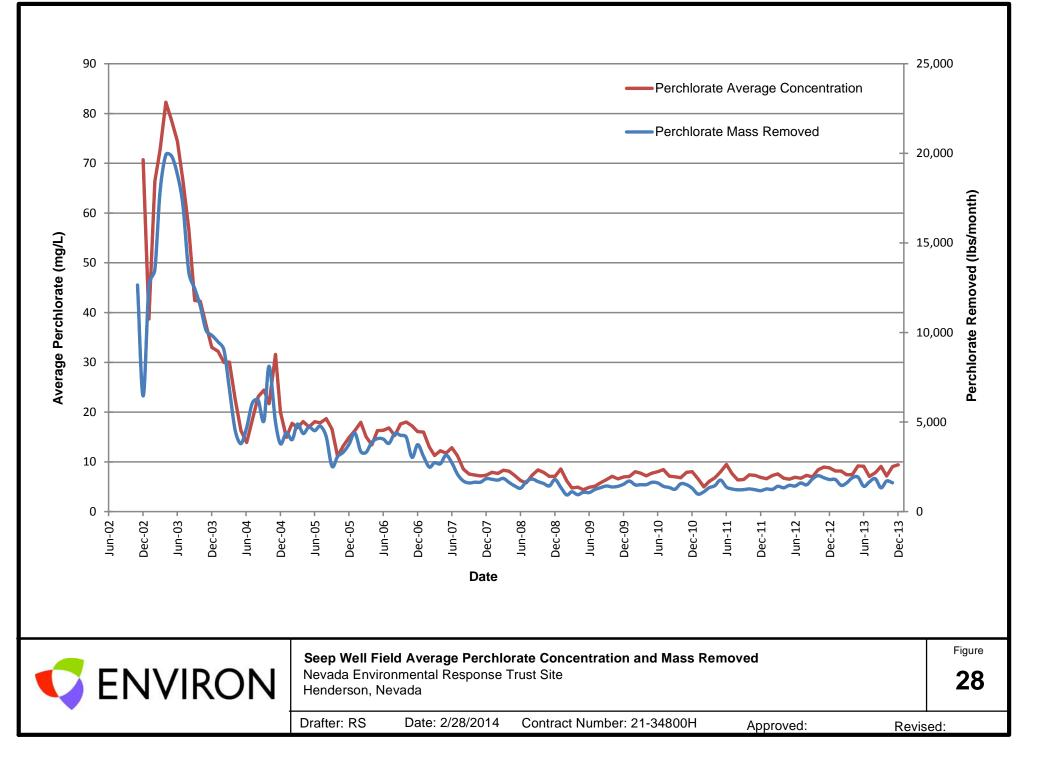
Revised:

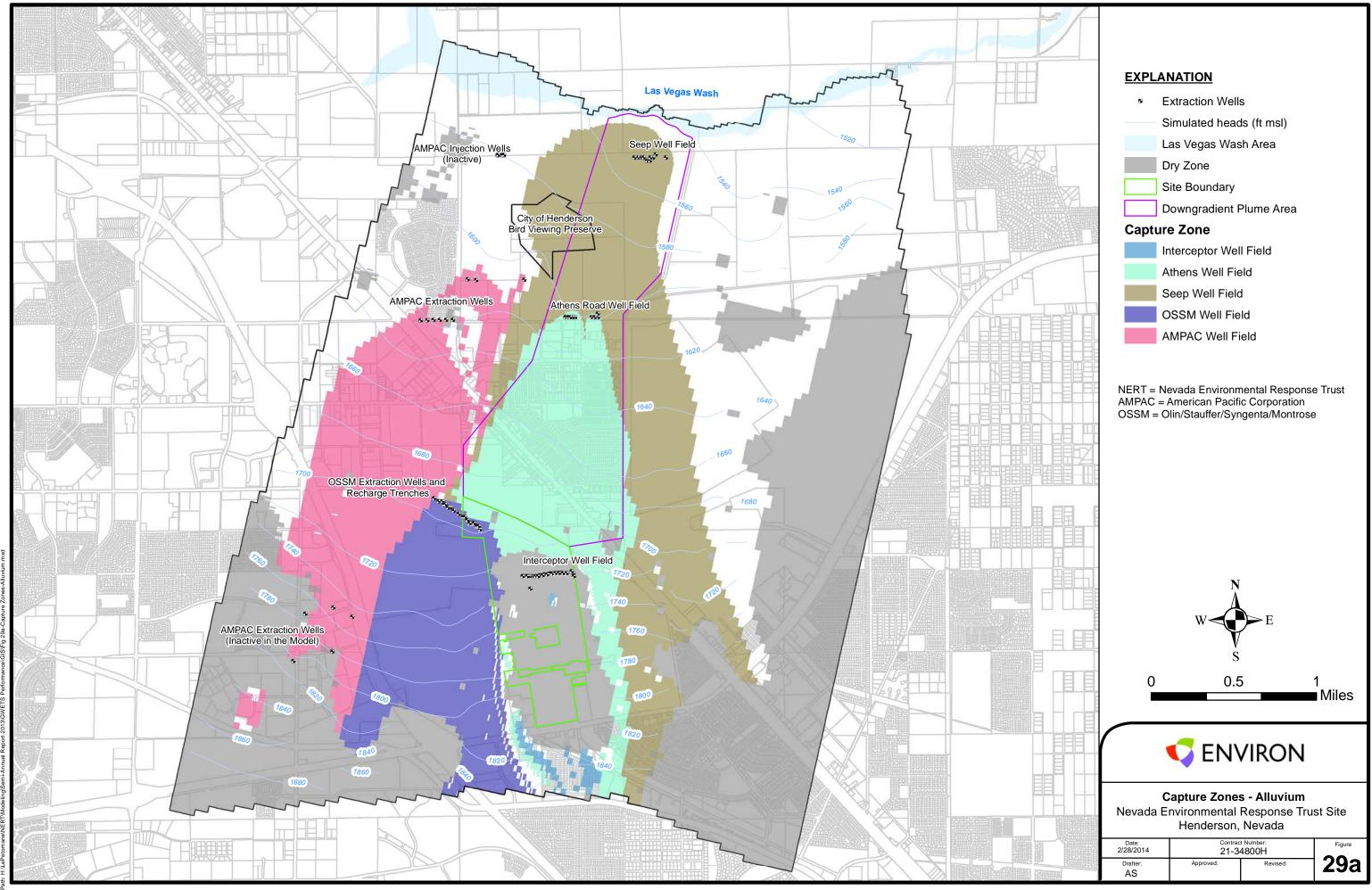
Jun-13

Dec-13

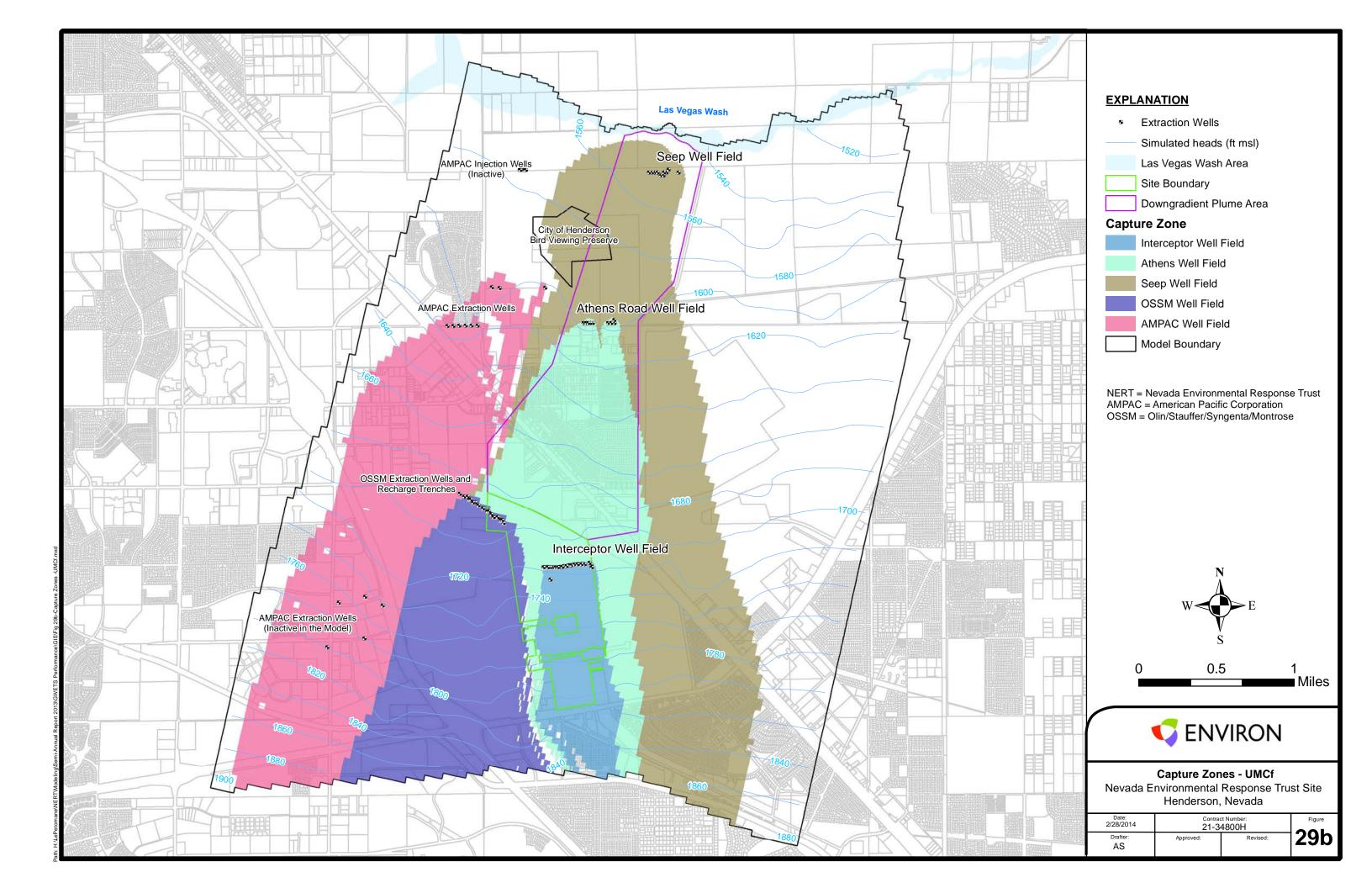


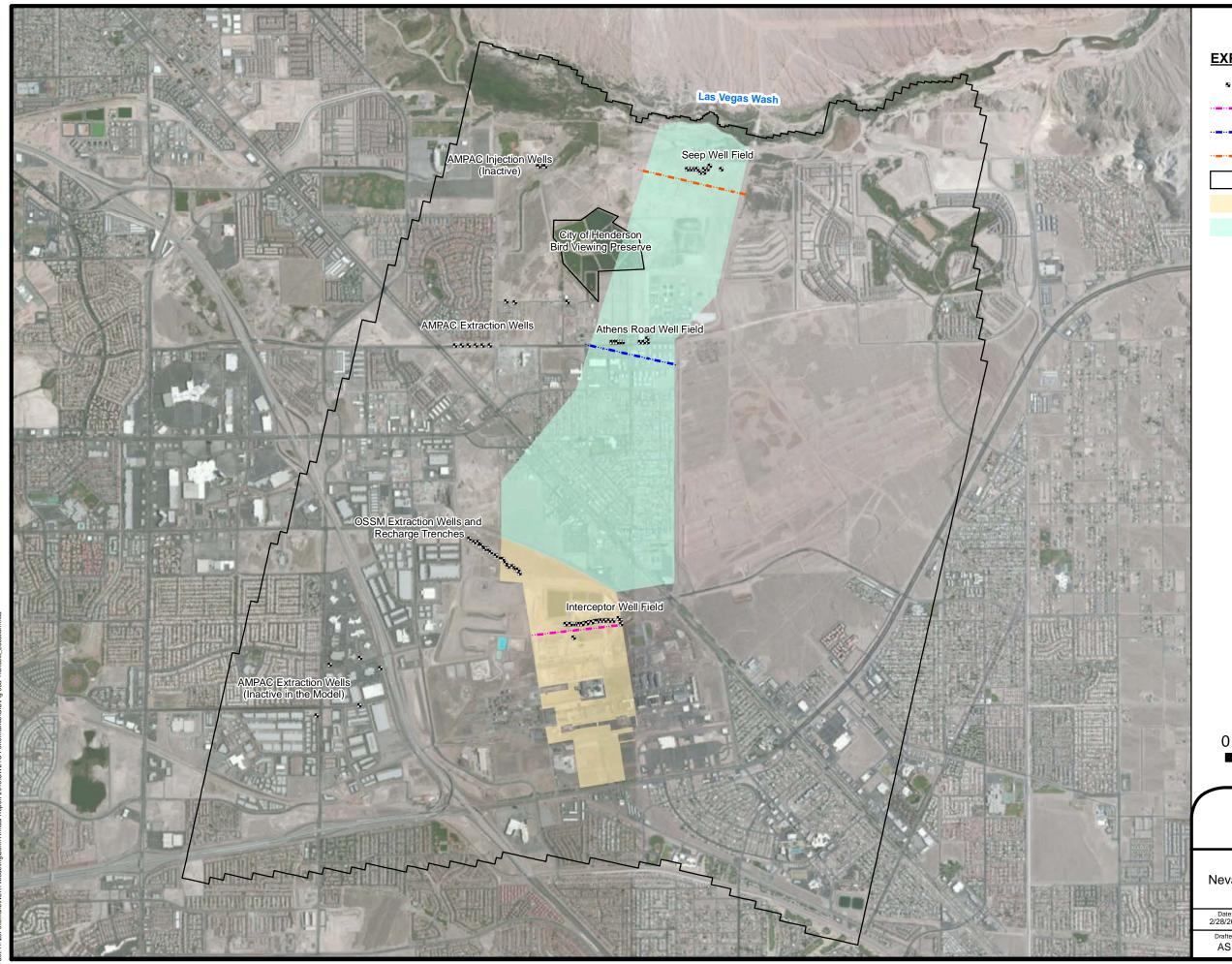






Path: H-\LePetomane\NERT\ModelingSemi-Annual Report 2013(GWETS Performance\GIS)Fig 29a-Capture Zones-Alluviun

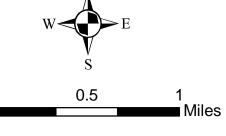




Path: H:LePetomane\NERT\Modeling\Semi-Annual Report 2013\GWETS Performance\GIS\Fig 30a-Transect_Location.mxd

EXPLANATION

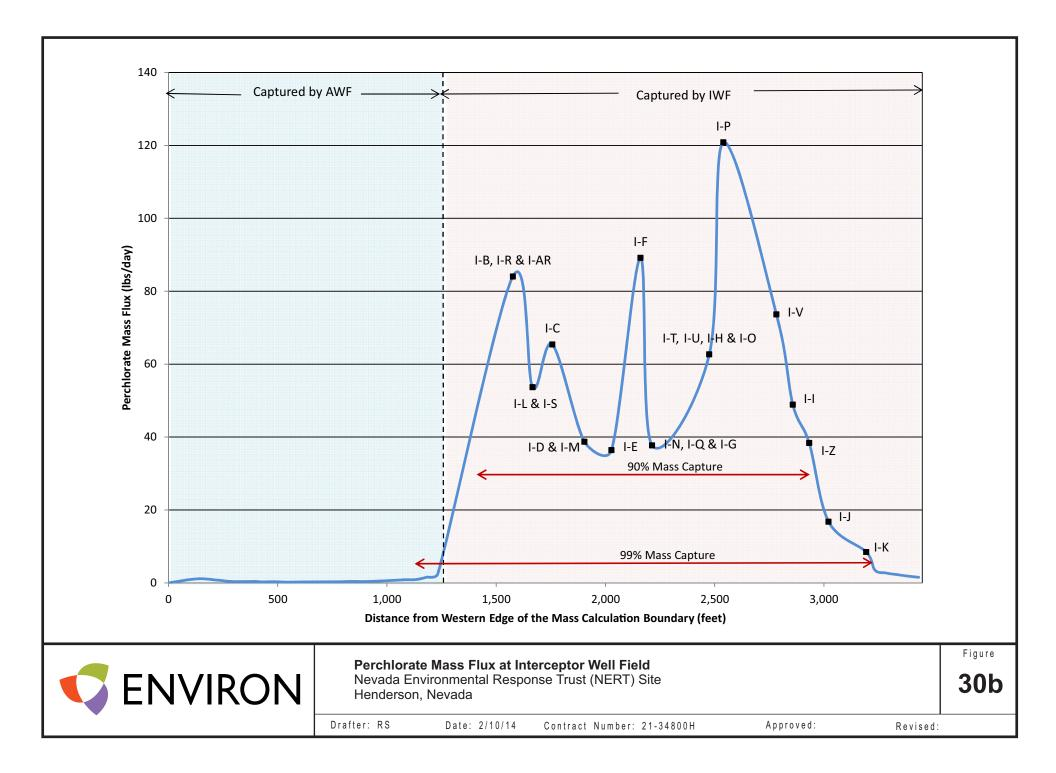
- Extraction Wells
- Transect Interceptor Well Field
- Transect Athens Road Well Field
- Transect Seep Well Field
- Model Boundary
 - Site Boundary
 - Downgradient Plume

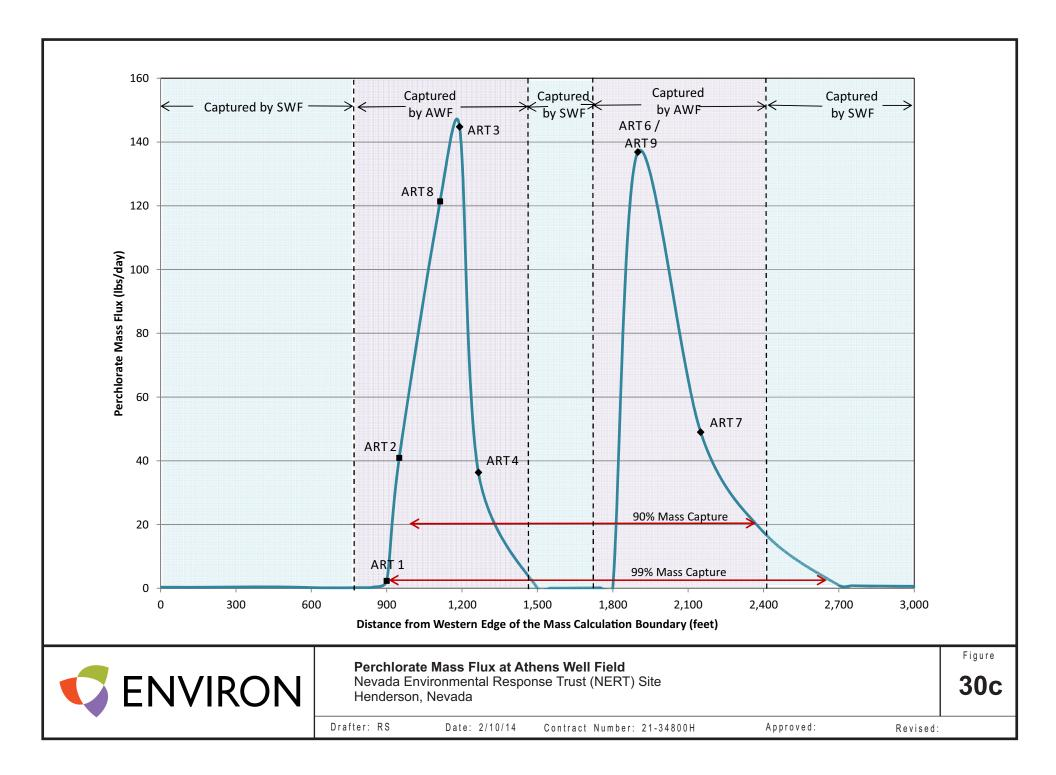


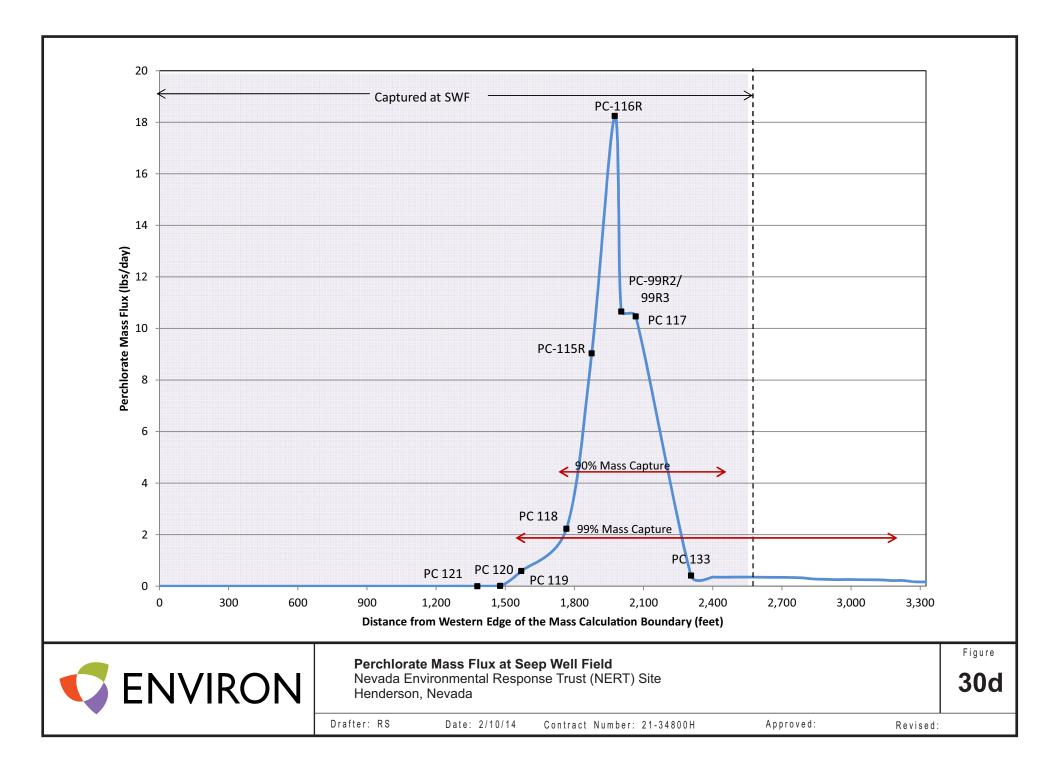
📢 ENVIRON

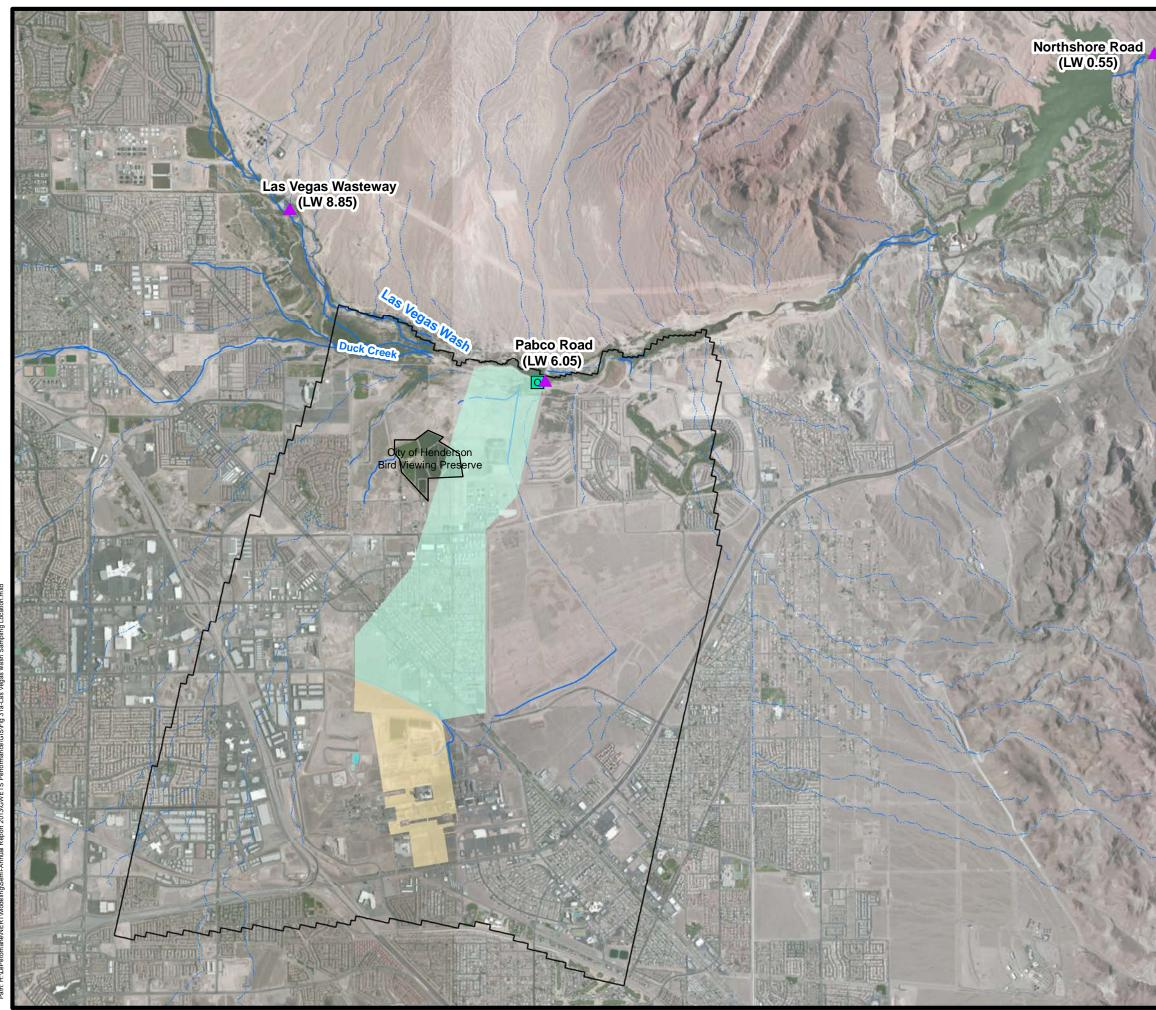
Mass Flux Transect Location Nevada Environmental Response Trust Site Henderson, Nevada

Date: 2/28/2014	Contract Number: 21-34800H		Figure
Drafter: AS	Approved:	Revised:	30a







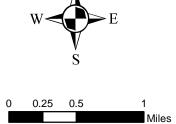




Legend

0

▲ USGS Stream Gauge Station NERT/AMPAC/TIMET Outfall Location Site Boundary Downgradient Plume Model Boundary

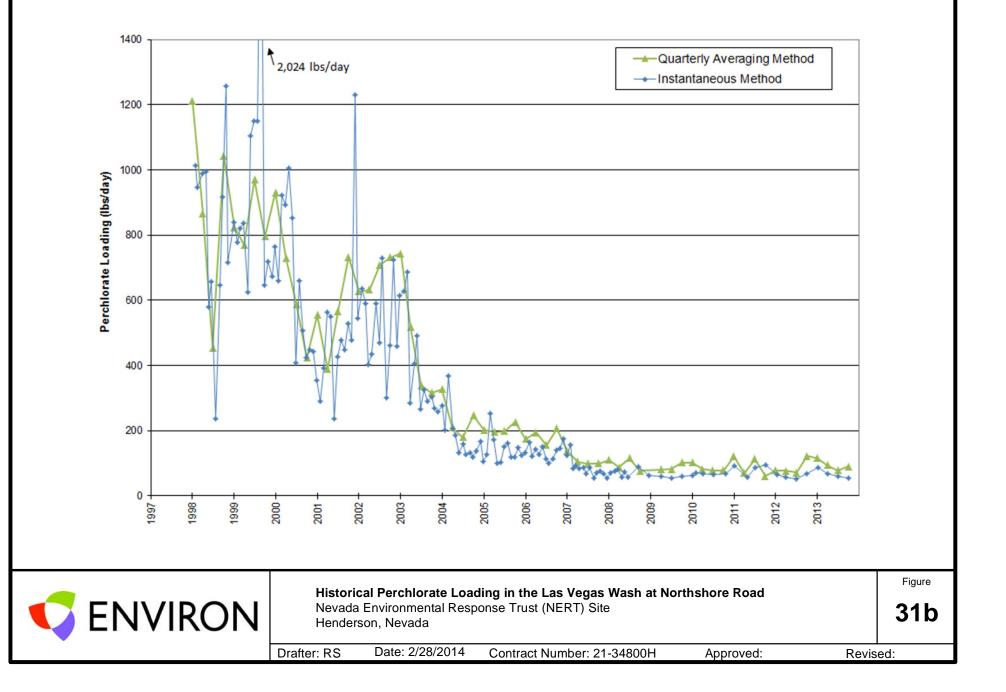


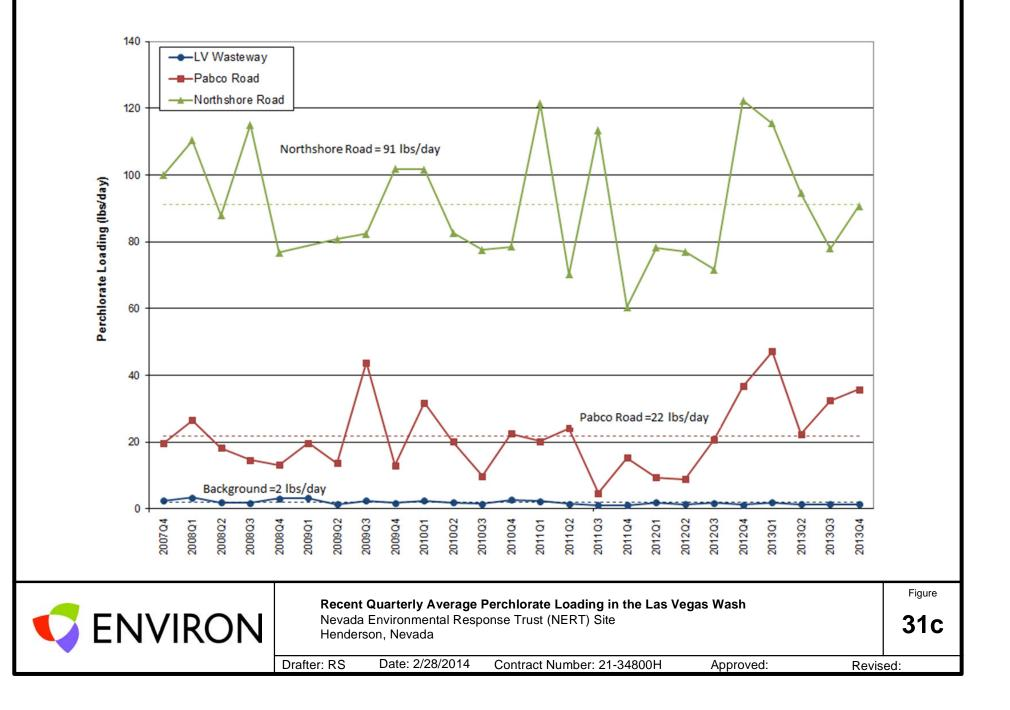
SENVIRON

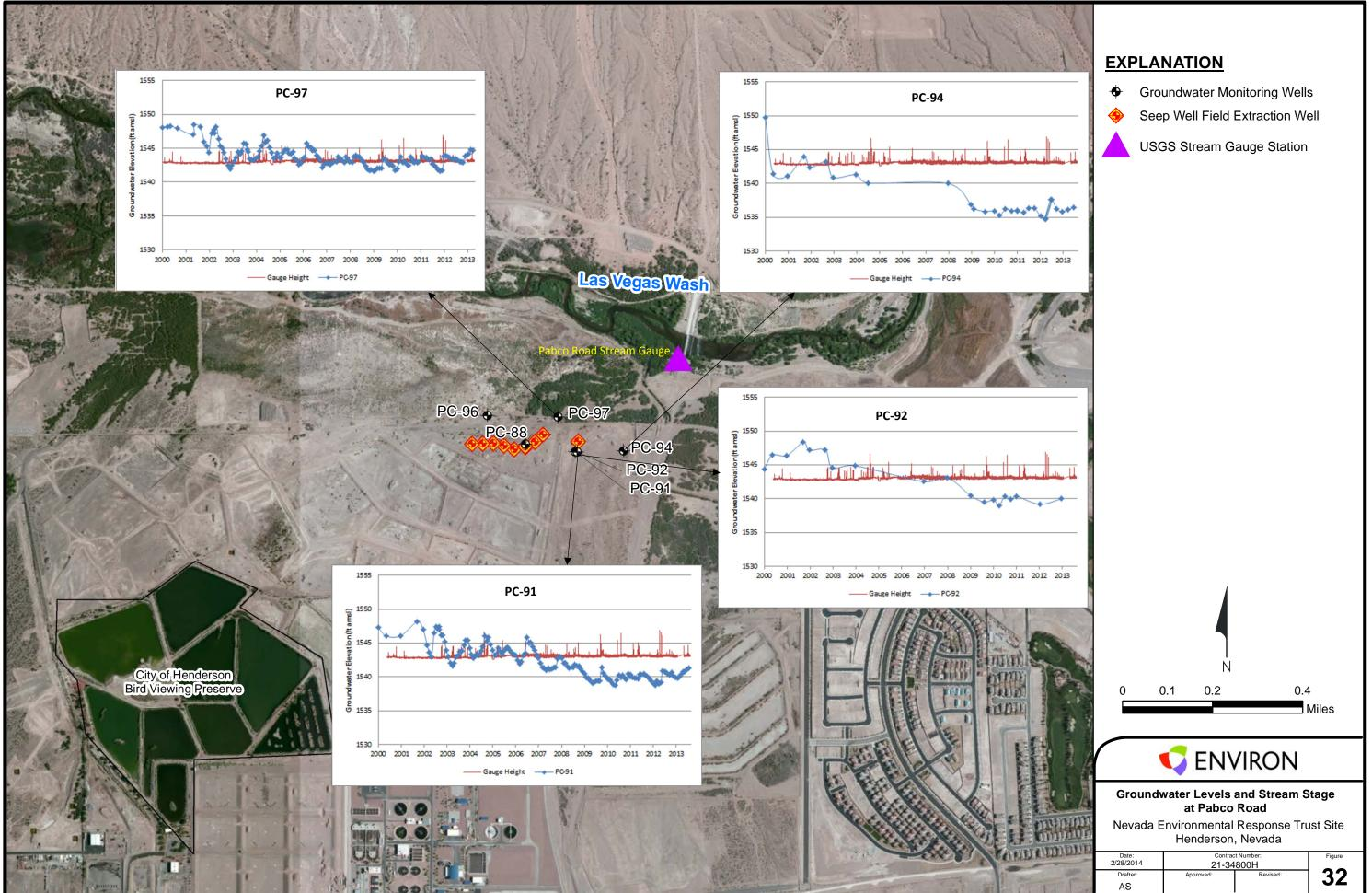
Sampling Locations in Las Vegas Wash

Nevada Environmental Response Trust Site Henderson, Nevada

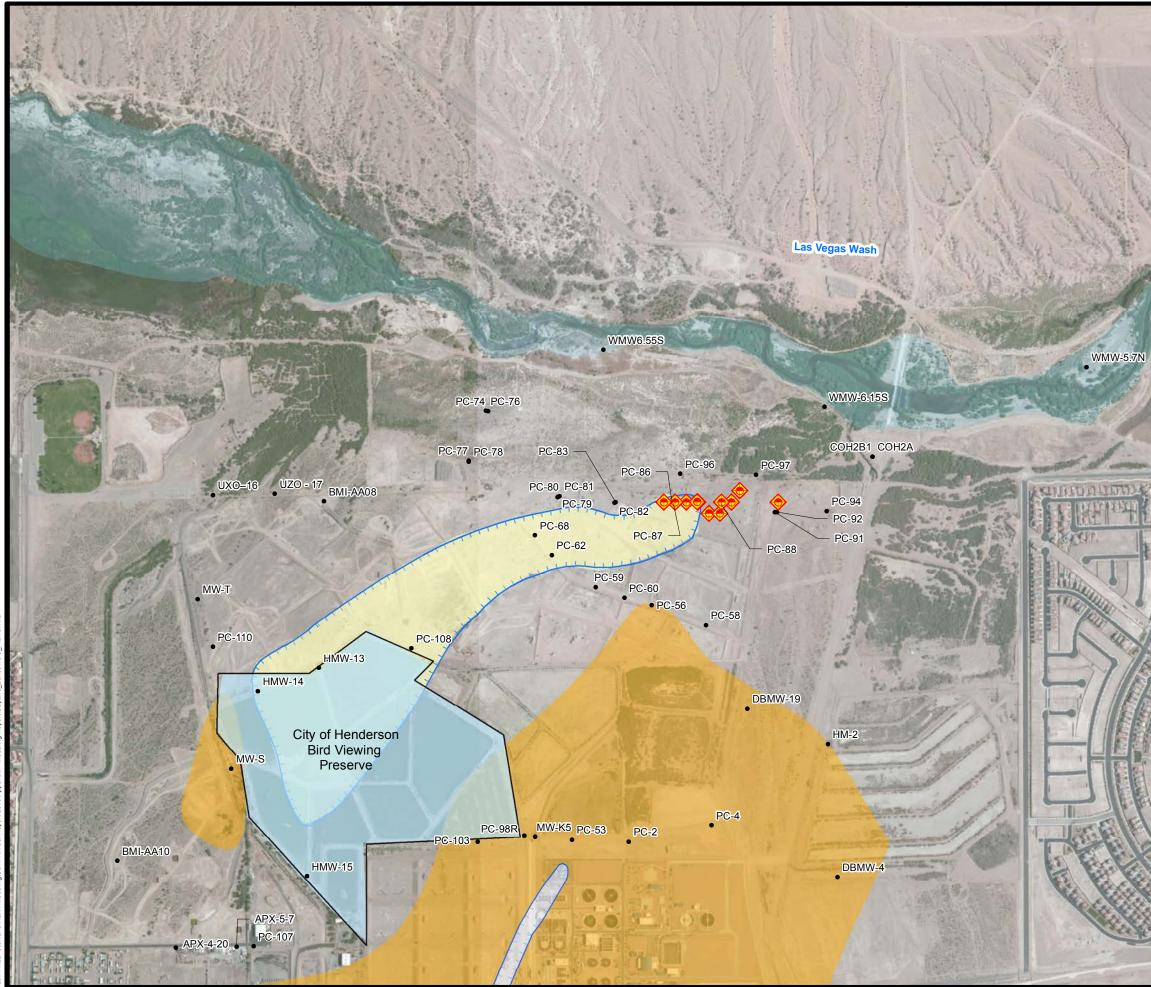
Date: 2/28/2014	Contract Number: 21-34800H		Figure
Drafter:	Approved:	Revised:	31a
AS			JIA







Path: H:\LePetomane\NERT:Modeling\Semi-Annual Report 2013\GWETS Performance\GIS\Fig 32a-GW Montioring wells-SWF.mxd






- Seep Well Field Extraction Well
- Shallow Water-Bearing Zone Well

Total Dissolved Solids, mg/L

- 5,000-10,000
- 2,500 5,000
- <2,500

WMW5.58S

北下市北





0.15



📢 ENVIRON

Total Dissolved Solids in Shallow Groundwater, May - June 2012 Nevada Environmental Response Trust Site Henderson, Nevada

100	,				
	Date: 2/28/2014	Contract Number: 21-34800H		Figure	
Net .	Drafter: AS	Approved:	Revised:	33	