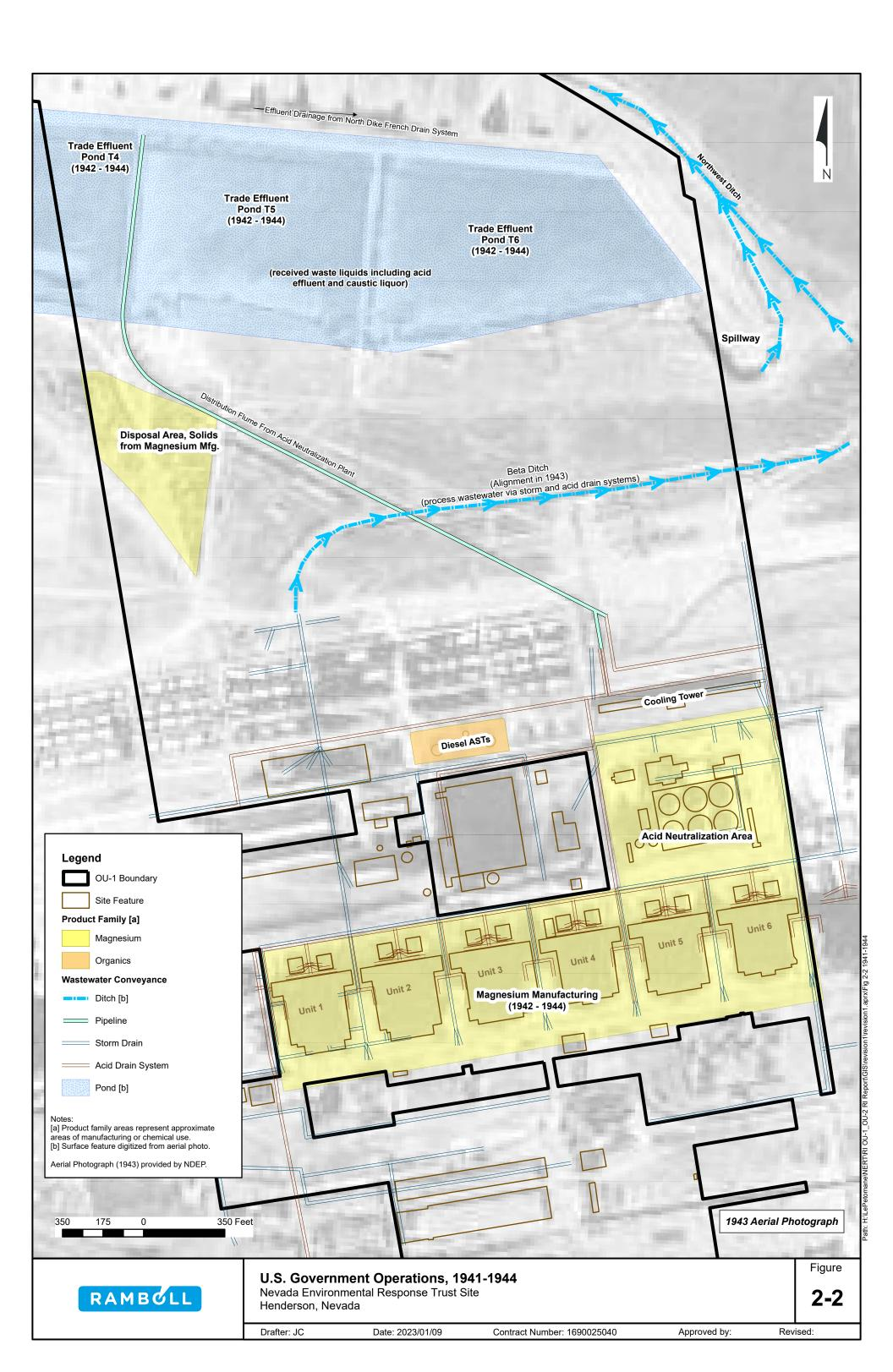
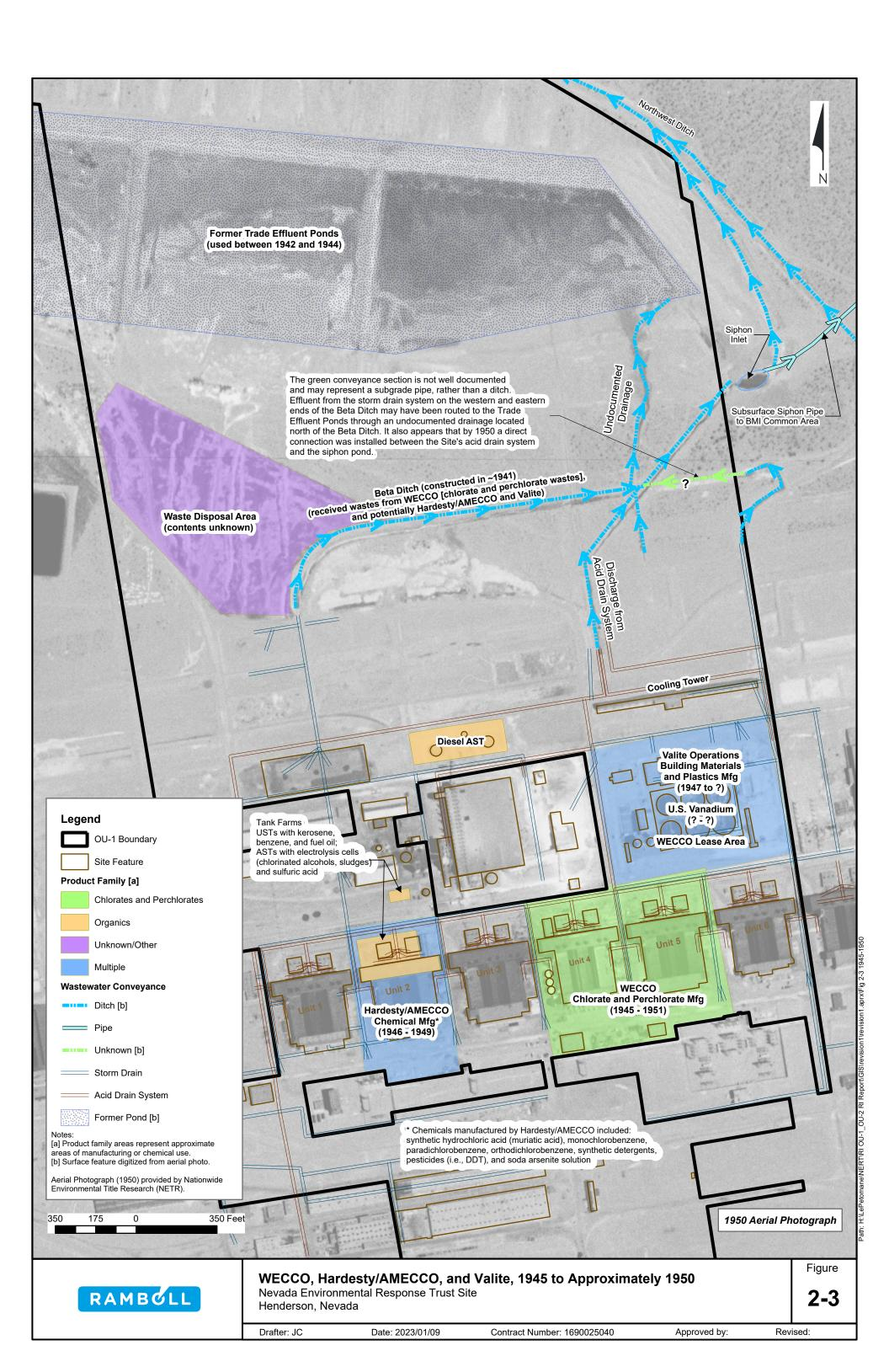


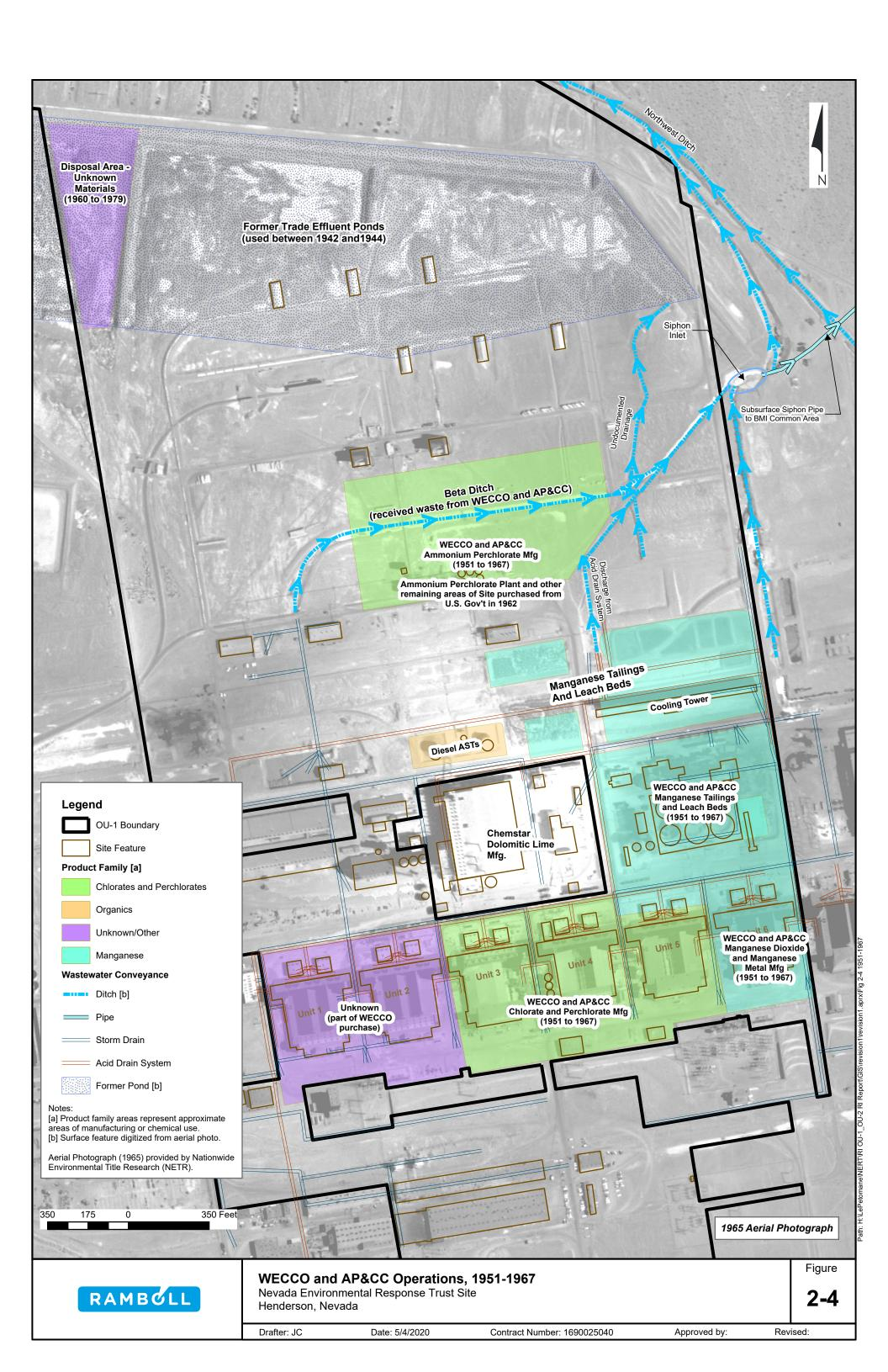
DRAFTED BY: RS

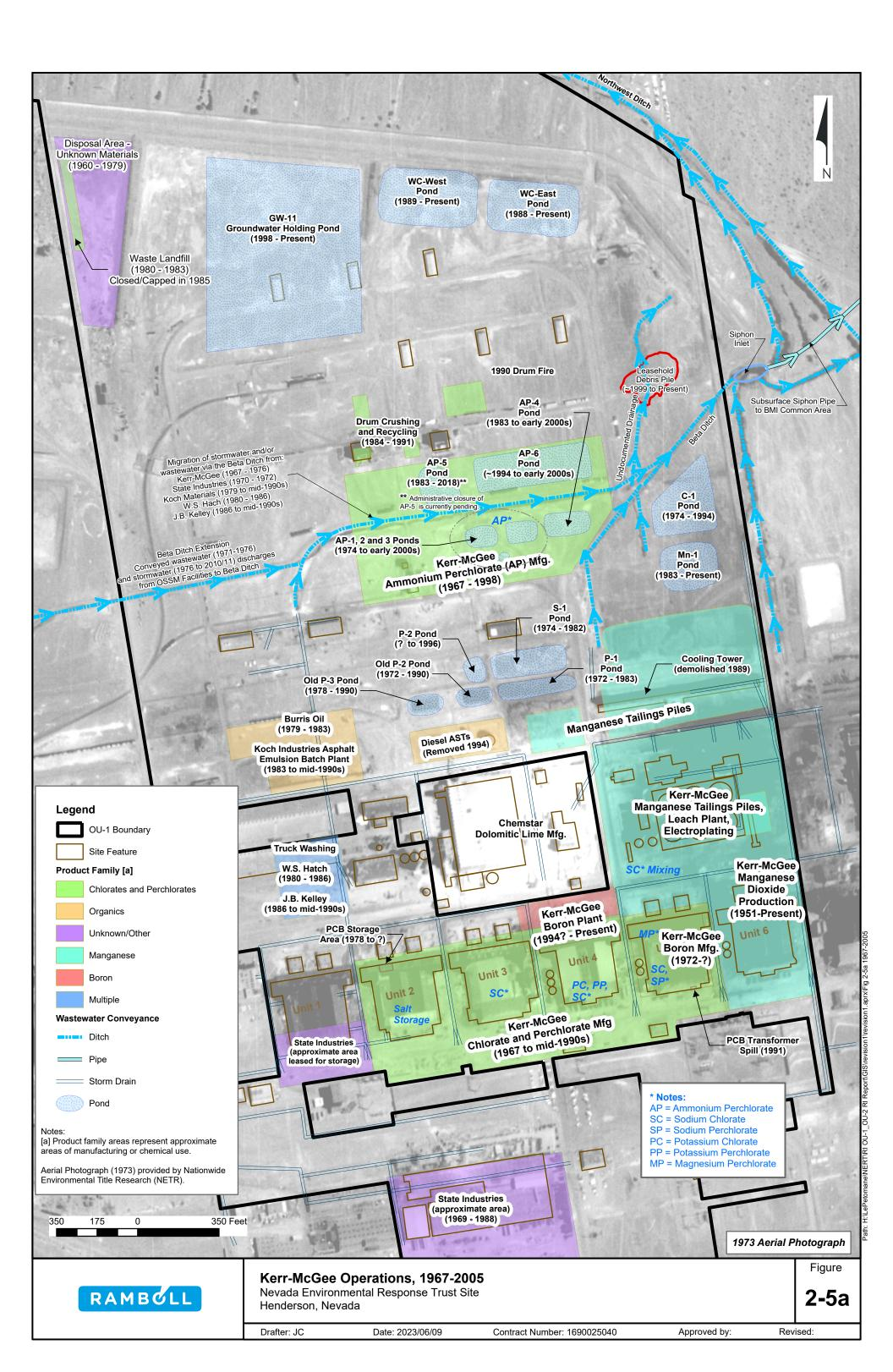
Fig	gure 2-6				
Tronox (2005 - 2011	Nevada Environmental Response Trust (NERT) (2011 - present)				
	ok title to the Site Fronox bankruptcy [2011]				
2005 Kerr-McGee spun off the mical business and change the name to Tronox	d				
Tro	onox (2005-2018)				
	nstructors (2001 - 2017)				
Angelo	nox (2005-2018) istructors (2001 - 2017) & Newton (2007 - 2018)				
	I Supply (2006 - present)				
feature did not receive process effluent from the NERT Site, but is orical influence on contaminant distribution. Is that do not include chemical manufacturing are described within 10 and Tables 2-2 and 2-4 for more detailed information regarding nanagement and waste disposal within the NERT RI Study Area. ation of the Beta Ditch extension are consistent with written sources, trate the Beta Ditch extension was installed between 1965 and 1967.					
2 to early 2000s) 994)/					
sent) ling Ponds (1998 to present	)	-			
2	010 2020	)			
		Figure			
		2-1			

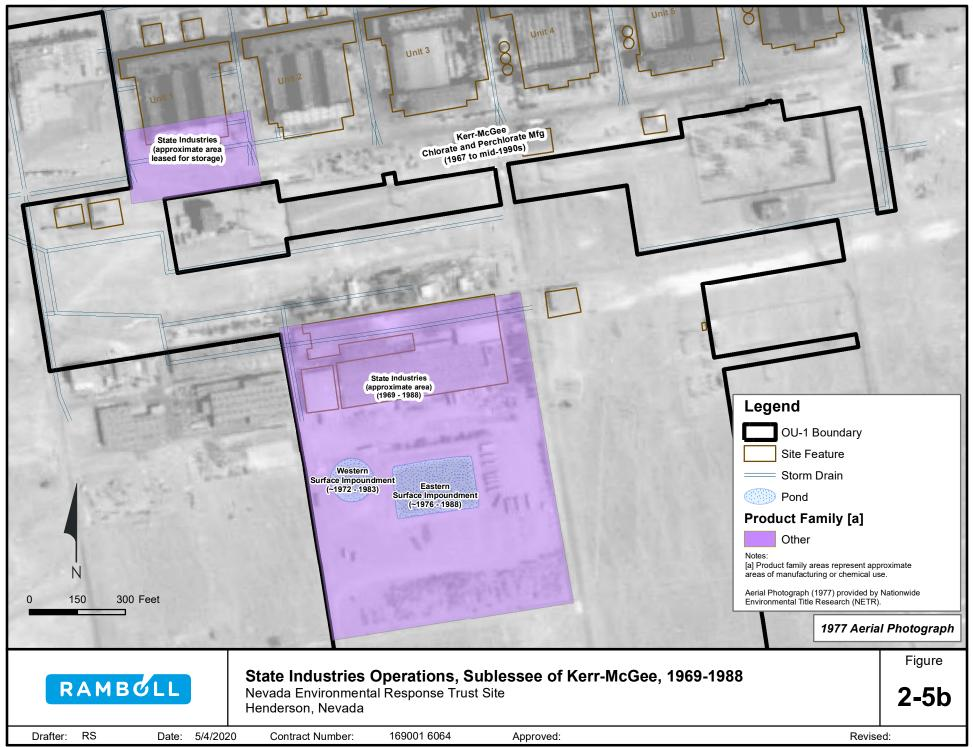
169001 6064



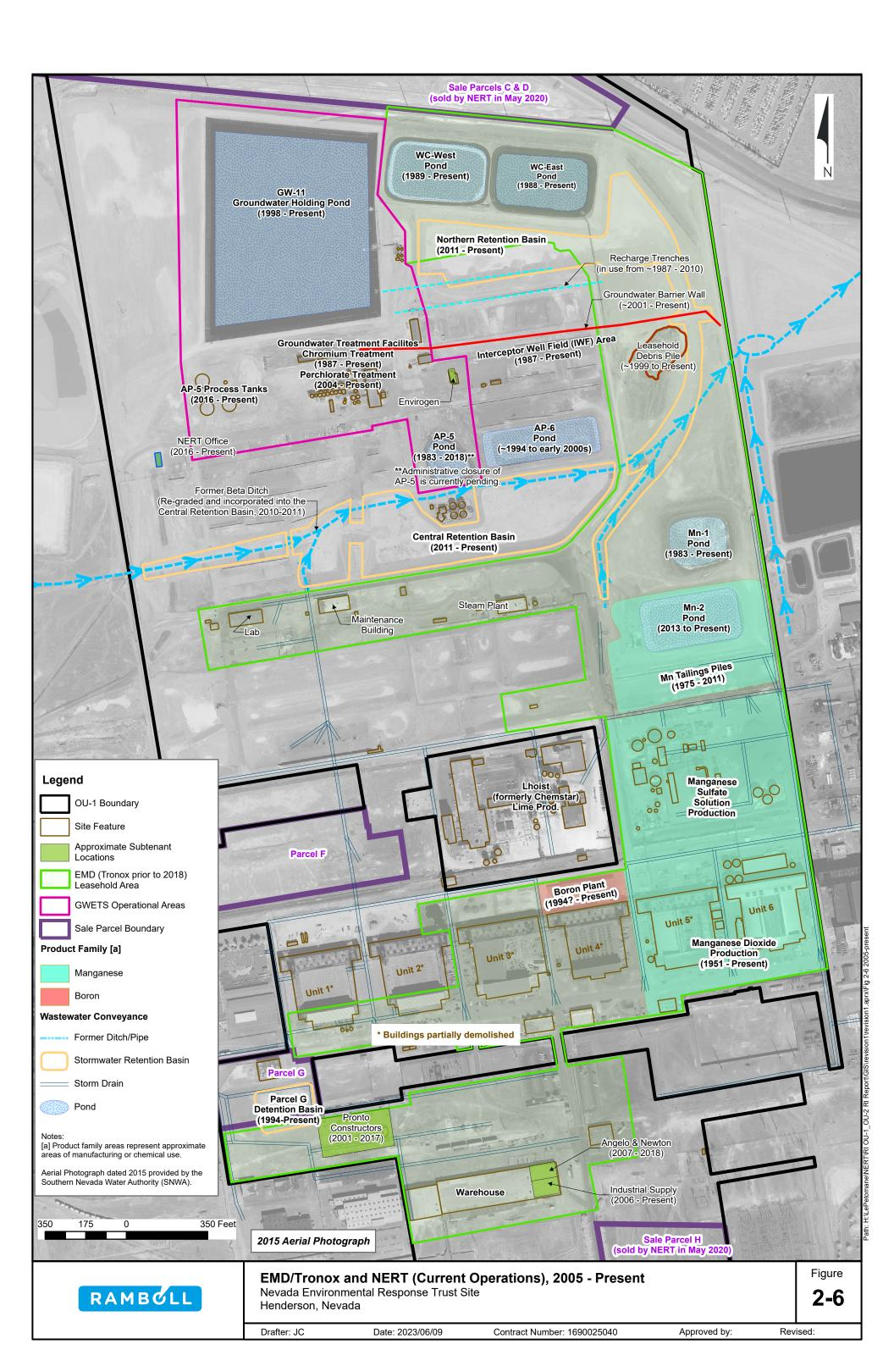


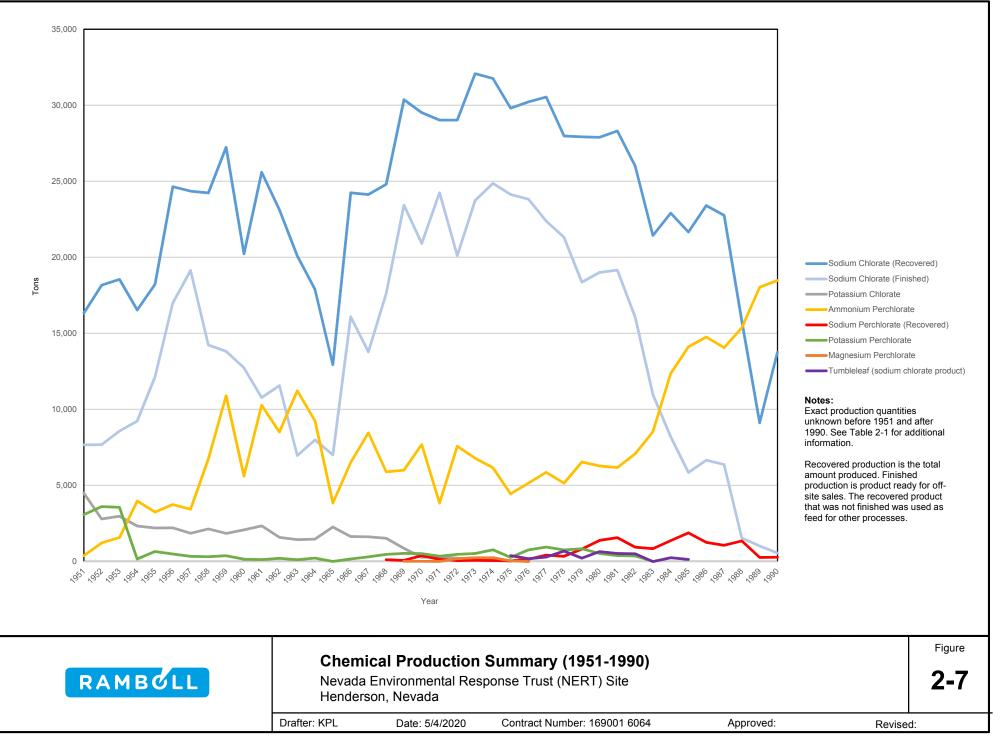


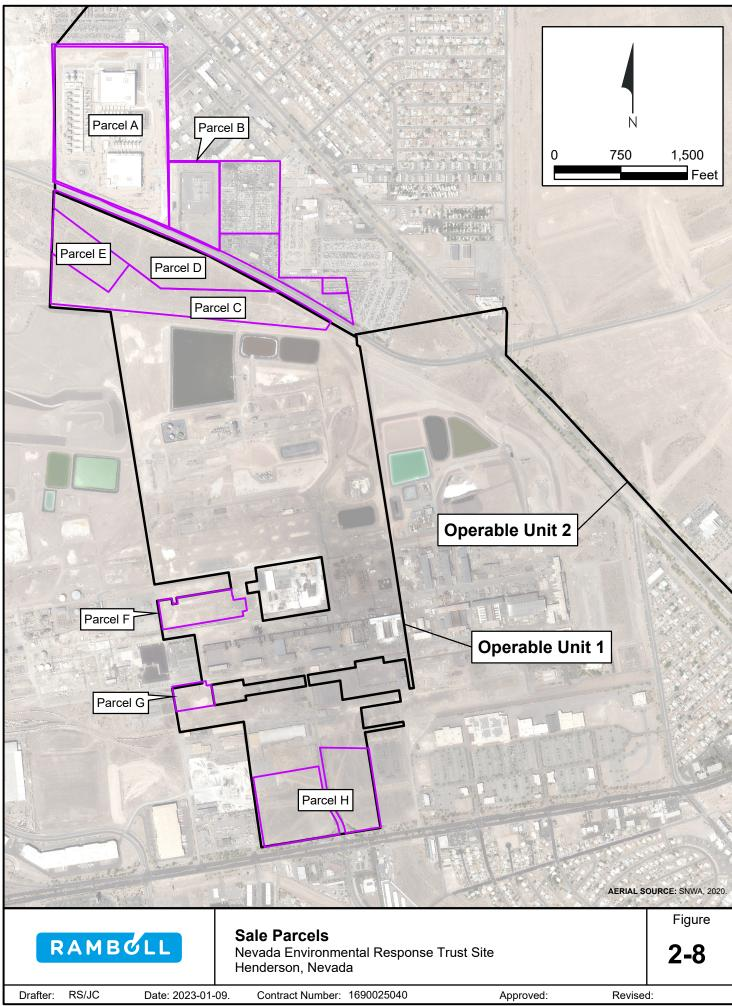




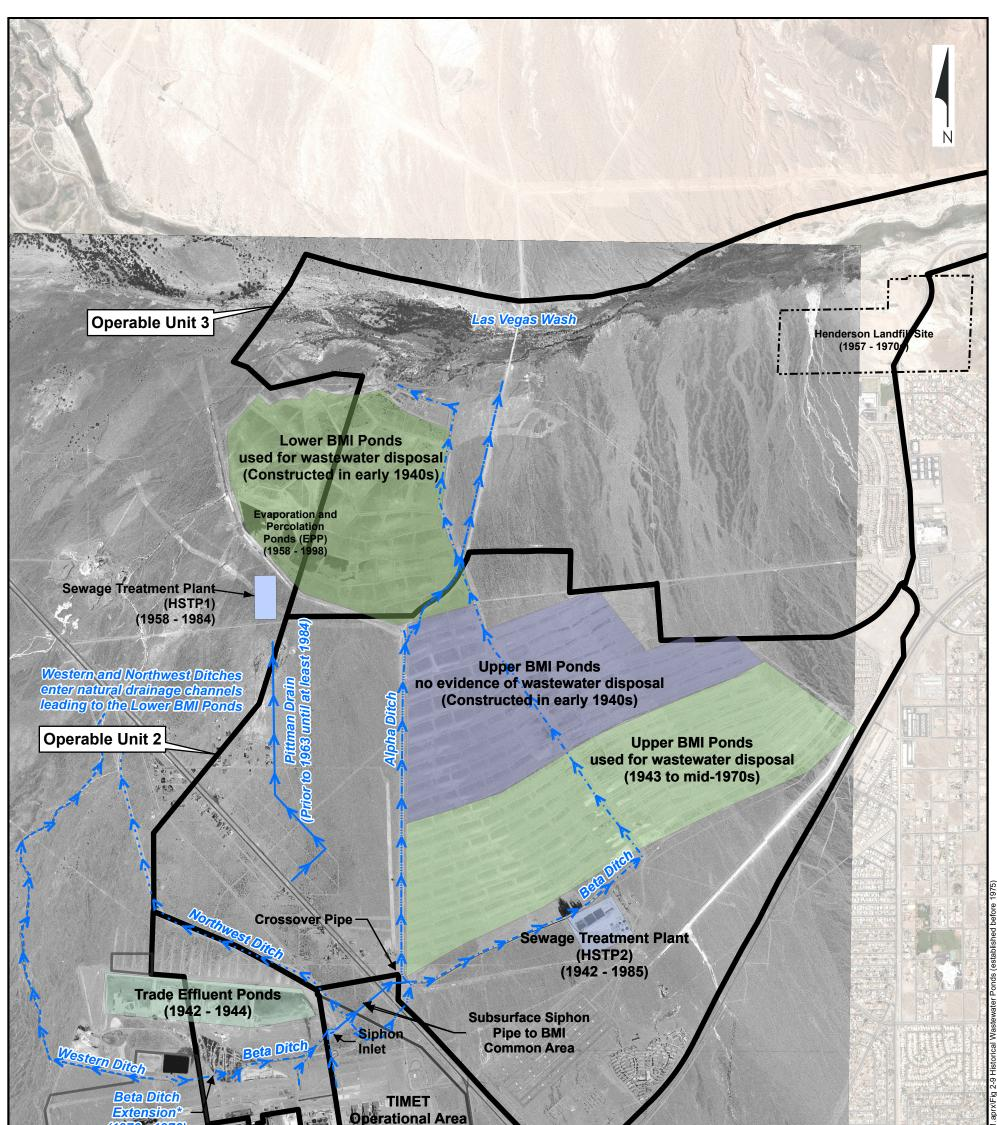
Path: \\wcevlfps1\ENG\LePetomane\NERT\RI OU-1\_OU-2 RI Report\Sections\Section 2 - Site History\GIS\fig\_2-5b\_1969-1988-2.mxd







Path: H:\LePetomane\NERT\RI OU-1\_OU-2 RI Report\GIS\revision1\revision1.aprx



(1970 - 1976) Former Stauffer Montrose Operational Area * Dates based on text within Geraghty However, aerial photographs indicate extension was installed sometime betwee 1:24,000 2,000 1,000 0 2,000 Fee	and Miller, 1993. the Beta Ditch en 1965 and 1967.	Operable Unit 1		Legend Derable Units 1950 Aerial Photog (with 2020 Southern Nevada Imagery shown in background aerial photograph is a	Water Authority d where no 1950
RAMBÓLL	Nevada Enviror Henderson, Ne	imental Response Trust S vada			Figure <b>2-9</b>
	Drafter: JC	Date: 2023/01/13	Contract Number: 1690025	040 Approved by:	Revised:

