## Log of Boring No. BRC-SB-19-A

### **BMI Site - Hydrogeologic Characterization**



**Drilling Method:** Rotary Sonic Borehole Total Depth: 98.5 ft bgs **Drilling Equipment:** Rotosonic **Borehole Diameter:** 8.5 in

**Drilling Contractor:** Prosonic Corporation **Boring Location:** Location 19 (Well ID: AA-19

Driller: Don Youngblood Depth to Water (ft. bgs): 30 ft bgs  $\nabla$ 

Sample Type: Split spoon

Sample Interval Continuous Type of Surface Seal: Logged By: Adam Norris

Blank Casing Type/Size: Screen Type/Size:

**Transition Sand Type:** 

Bentonite-Grout 4" Sch 80 PVC

N/A

4" Sch 80 PVC Bottom of Screen (ft. bgs): Type of Sand Pack:

**Monitoring Well Construction** 

Screen Slot Size: 0.010 in Top of Screen (ft. bgs): 22 ft bas

42 ft bgs #10 x 20

Basic Remediation

Sample Recovery Sample Retained Sample Interval Elevation (MSLD) Analysis Sample Type (feet) ٥


Date Started: 7/8/04

Date Completed: 7/9/04

Lithology

Soil Description

**Well Construction** 



Project No. 3850360 Log of Boring: BRC-SB-19-A



Page 1 of 4


### BMI Site - Hydrogeologic Characterization



#### Henderson, Nevada

## Log of Boring No. BRC-SB-19-A

Depth Elevation (MSLD)	Sample Type	Sample Interval	Sample Recovery (feet)	Sample Retained for Analysis	PID	Lithology	Soil Description	Well Construction
---------------------------	-------------	-----------------	------------------------	---------------------------------	-----	-----------	------------------	-------------------



**Project No.** 3850360

Log of Boring: BRC-SB-19-A




### **BMI Site - Hydrogeologic Characterization**



#### Henderson, Nevada

# Log of Boring No. BRC-SB-19-A

Depth Elevation (MSLD)	Sample Type	Sample Interval	Sample Recovery (feet)	Sample Retained for Analysis	PID	Lithology	Soil Description	Well Construction
---------------------------	-------------	-----------------	------------------------	------------------------------	-----	-----------	------------------	-------------------

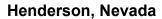


**Project No.** 3850360

Log of Boring: BRC-SB-19-A



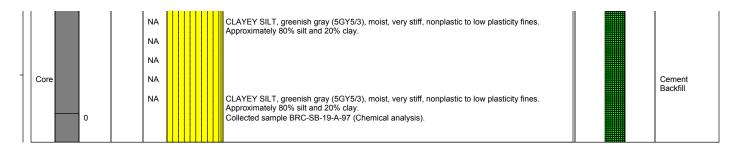
## **BMI Site - Hydrogeologic Characterization**



# Log of Boring No. BRC-SB-19-A

Basic Remediation

Depth Elevation (MSLD)	e Type	Sample Interval (feet)	Sample Retained for Analysis	PID	Lithology	Soil Description	Well Construction	



Project No. 3850360 Log of Boring: BRC-SB-19-A



Page 4 of 4