

# STATE OF NEVADA

Department of Conservation & Natural Resources

DIVISION OF ENVIRONMENTAL PROTECTION

Jim Gibbons, Governor Allen Biaggi, Director

Leo M. Drozdoff, P.E., Administrator

July 21, 2008

Susan Crowley Tronox LLC PO Box 55 Henderson, Nevada 89009

Re:

Tronox LLC (TRX)

NDEP Facility ID #H-000539

Nevada Division of Environmental Protection (NDEP) Response to: Phase B Source Area Investigation Work Plan Area III (Eastern LOUs). Tronox LLC Facility, Henderson, Nevada Dated June 27, 2008

Dear Ms. Crowley,

The NDEP has received and reviewed TRX's Phase B Area III Sampling Analysis Plan (SAP) identified above and finds the document acceptable with the conditions and comments provided in Attachment A.

Errata sheets should be submitted based on the comments found in Appendix A as noted. TRX should additionally provide an annotated response-to-comments (RTC) letter as part of the errata submittal. Alternately, in place of an RTC letter, TRX can discuss these comments with the NDEP in a meeting or via phone. Please advise the NDEP regarding the schedule for this submittal. Please note that it is NDEP's intent that TRX should be able to proceed with implementation of this SAP upon submittal of the errata and RTC letter (or completion of meeting with NDEP in lieu of the RTC letter).

Please contact the undersigned with any questions at sharbour@ndep.nv.gov or (702) 486-2850 extension 240.

Sincerely,

Shannon Harbour, P.E.

Staff Engineer III

Bureau of Corrective Actions

Special Projects Branch

NDEP-Las Vegas Office

SH:bar:sh





CC: Jim Najima, NDEP, BCA, Carson City

Brian Rakvica, NDEP, BCA, Las Vegas

Keith Bailey, Environmental Answers LLC, 3229 Persimmon Creek Drive, Edmond, OK 73013

Sally Bilodeau, ENSR, 1220 Avenida Acaso, Camarillo, CA 93012-8727

Barry Conaty, Akin, Gump, Strauss, Hauer & Feld, L.L.P., 1333 New Hampshire Avenue, N.W., Washington, D.C. 20036

Brenda Pohlmann, City of Henderson, PO Box 95050, Henderson, NV 89009

Mitch Kaplan, U.S. Environmental Protection Agency, Region 9, mail code: WST-5, 75 Hawthorne Street, San Francisco, CA 94105-3901

Ebrahim Juma, DAQEM, PO Box 551741, Las Vegas, NV, 89155-1741

Ranajit Sahu, BRC, 311 North Story Place, Alhambra, CA 91801

Rick Kellogg, BRC, 875 West Warm Springs, Henderson, NV 89011

Mark Paris, Landwell, 875 West Warm Springs, Henderson, NV 89011

Craig Wilkinson, TIMET, PO Box 2128, Henderson, Nevada, 89009-7003

Kirk Stowers, Broadbent & Associates, 8 West Pacific Avenue, Henderson, Nevada 89015

George Crouse, Syngenta Crop Protection, Inc., 410 Swing Road, Greensboro, NC 27409

Nick Pogoncheff, PES Environmental, 1682 Novato Blvd., Suite100, Novato, CA 94947

Lee Erickson, Stauffer Management Company, P.O. Box 18890, Golden, CO 80402

Michael Bellotti, Olin Corporation, 3855 North Ocoee Street, Suite 200, Cleveland, TN 37312

Curt Richards, Olin Corporation, 3855 North Ocoee Street, Suite 200, Cleveland, TN 37312

Paul Sundberg, Montrose Chemical Corporation, 3846 Estate Drive, Stockton, California 95209

Joe Kelly, Montrose Chemical Corporation of CA, 600 Ericksen Avenue NE, Suite 380, Bainbridge Island, WA 98110

Teri Copeland, 5737 Kanan Road #182, Agoura Hills CA 91301

Paul Hackenberry, Hackenberry Associates, LLC, 550 W. Plumb Lane B425, Reno, NV 89509

Kelly Black, Neptune and Company, Inc., 8550 West 14th Street, Suite 100, Lakewood, CO 80215

# Attachment A

- 1. General comment, NDEP has noted numerous typographic errors and cross-referencing errors in the text, tables, and figures of this document but will not list these in this response letter. TRX should review documents in greater detail and revise as necessary prior to submittal.
- 2. General comment, some site-wide changes to the sampling plan have been requested under separate cover. Please refer to separate letter dated July 21, 2008.
- 3. General comment, NDEP noted numerous errors in the Medium Specific Screening Levels (MSSLs), Maximum Contaminant Levels (MCLs), etc. listed in the tables of the main text and Appendix A LOU packages and notes the following (TRX should note that the following is not an exhaustive list):
  - a. TRX should review these values in greater detail and revise as necessary prior to the submittal of future documents.
  - b. The non-cancer endpoint MSSL for arsenic is used instead of the cancer endpoint MSSL.
  - c. TRX did not include the MSSL for titanium.
  - d. TRX did not include the MSSL for thallium.
  - e. TRX should use the values listed for the outdoor worker as these are more stringent. Indoor workers will be addressed using the indoor air pathway.
  - f. TRX should list the more stringent of the cancer vs. non-cancer endpoint MSSLs for each contaminant.
- 4. Section 1.0, page 1-2, it is the NDEP's expectation that TRX will meet with the NDEP to discuss the format of the final Phase B Source Area Investigation Report prior to submittal.
- 5. Section 1.1, page 1-3, 3<sup>rd</sup> paragraph, it is the NDEP's expectation that TRX will meet with the NDEP to discuss data usability prior to the submittal of the final Phase B Source Area Investigation Report.
- 6. Section 1.2, page 1-5, TRX lists the Phase A Investigation Results Report as a document of record. TRX should note that the NDEP accepted the submittal of the Phase B SAPs in lieu of TRX submitting a revised Phase A Report. Additionally, while the validated data presented in the Phase A Report was approved by the NDEP, the procedures/methodologies, recommendations, and conclusions in the Phase A Report were neither approved nor rejected by the NDEP.
- 7. Section 2.2.1, page 2-3, 2<sup>nd</sup> paragraph, TRX states that "If current operations do not exacerbate contamination, future closure may not require sampling for the full SRC list (i.e., if a chemical is not detected in the Phase B Source Area Investigation and is not a part of the process associated with the LOU, it may not be analyzed for at the time of closure)." The NDEP does not necessarily concur with this statement at this time and will review this issue at the time of closure.
- 8. Section 2.2.1, page 2-4, 4<sup>th</sup> paragraph, TRX should include discussion on groundwater as a source of continuing soil contamination.
- 9. Section 2.3.2, page 2-6, 1<sup>st</sup> bullet, NDEP has added PCBs and TPH DRO/ORO analysis to any borings located in the vicinity of Western Area Power Administration (WAPA) property. Please see comments below.
- 10. Tables, the NDEP has the following comments:
  - a. Table 2, the NDEP has the following comments

- i. TRX should submit errata pages for Table 2 that addresses the following comments for Table 2 and the comments for Appendix A as appropriate.
- ii. The analysis indicated for PCBs on the column header is incorrect. This should include Aroclor <u>and</u> congener analysis.
- iii. TRX should indicate in a footnote that platinum will be added to the analyses for boring SA132 and SA34.
- iv. The following borings should include the corresponding analyses:
  - 1. SVOCs: SA141, SA142, SA171, SA140, SA36, SA174, SA132, SA112, and SA34
  - 2. Cyanide:
    - a. TRX should note that NDEP requested that "all borings located in Area 4 west of column 6 (not inclusive) and all borings associated with LOU 60 downstream of the LOU 63 conveyance piping junction" in the June 18, 2008 response letter to the Phase B Area IV SAP.
    - b. NDEP acknowledges that TRX will analyze all samples collected in Area I for total cyanide.
  - 3. PCBs: SA177, RSAR8, SA34 and RSAS8
  - 4. TPH DRO/ORO: SA157, SA178, SA141, SA142, SA171, SA140, SA36, SA174, and SA177
  - 5. TPH GRO: SA36
  - 6. 1,4-dioxane: SA177, RSAR8, SA34
- b. Table 3, the NDEP has the following comments:
  - i. General comment, TRX should note that the NDEP does not necessarily agree that the selected wells are representative of the up-gradient, down-gradient and/or cross-gradient conditions as stated in the Appendix A LOU packets. The NDEP does note that the overall coverage of the groundwater sampling plan appears adequate.
  - ii. TRX should add analysis for 1,4-dioxane for all wells associated with this area.
  - iii. As noted previously, for wells with unknown lithology TRX should note that the use of this data will be limited. NDEP requests that TRX either determine the lithology (e.g.: through a down-hole camera) or re-drill the wells.
- c. Table 4, LOU 20 Appendix A package and Table 4 are not consistent in regards to Goal of Closure.
- d. Table 6, TRX should note that this table was not reviewed in detail by the NDEP as it is NDEP's assumption that this table is consistent with the approved QAPP.
- e. Table 7, TRX should note that this table was not reviewed in detail by the NDEP as it is NDEP's assumption that this table is consistent with the approved QAPP.
- 11. Figure 4, NDEP noted that the wells used in this figure are not the same as those listed for the Phase B site-wide groundwater investigation. TRX should at a minimum use these wells in the creation of this figure.
- 12. Plate A, update this plate to include the following comments to the Appendix A LOU packets that affect boring placement.
- 13. Appendix A, the NDEP has the following comments:
  - a. LOU 20 (Pond C-1 and Associated Piping in Area III), the NDEP has the following comments (please see the corresponding attached figure as necessary):
    - i. RSAP7 should be moved north adjacent to LOU 59 just past where LOU 59 crosses LOU 60.

- ii. SA36 should be moved north adjacent to LOU 20 piping and over LOU 60.
- iii. Significant inconsistencies have been noted between Table A, the text of the areaspecific CSM, and the main body of the report. For example, based upon the text, all judgmental samples should include TPH analysis. Table A does not show this, please note that this analysis should be added. Table A includes dioxin/furan analysis, however, this is not described in the text. No change to the table is necessary. SVOC analysis proposed on the Table is also not consistent with the text. SVOC analysis should be added to location SA36. These comments are compiled into the NDEP's comments listed above for Table 2, however, they are included herein as an example.
- iv. LOU 24 and 46 (Mn Tailings Area and Old Main Cooling Tower), the NDEP has the following comments (please see the corresponding attached figure as necessary):
- v. TRX should clarify if the starting point (i.e. surface) for sample collection located over the Mn tailings pile is at the soil-tailings interface.
- vi. SA139 should be moved to a point just north of the Mn tailings pile approximately halfway between wells M-35 and CLD4-R. Additionally, a groundwater monitoring well should be installed at this location.
- vii. An additional boring should be located within the surface flow area indicated on Figure A of the LOU.
- b. LOU 34E, 47, 48, 49, 50, 51, and Area 70 (Operational Manganese Leach Plant and Former US Vanadium Site)
  - i. General comment, TRX should note that the tailings status as non-hazardous waste is not pertinent to Site characterization. This is a comment that applies to other statements within the subject document and will not be repeated for each instance.
  - ii. TRX notes that the ore is ½" to 1" in diameter. It is likely that there is a percentage of "fines" within the ore and this should be acknowledged.
  - iii. RSAO8 should be converted to an additional groundwater monitoring well.
  - iv. An additional boring should be located in the northern portion of LOU 47 (Historical) over LOU 60.
- c. LOU 44 and 37 (Unit 6 Basement and Former Satellite Accumulation Point, Unit 6 Maintenance Shop)
  - i. TRX should note that characterization under the Unit buildings is not precluded due to continued operations. Angled or directional borings may be used to characterize under the active portions of the buildings.
  - ii. TRX should provide additional information of the cathode wash and storage areas adjacent to LOU 44.
  - iii. TRX should add the following analyses to the borings associated with this LOU: PCBs and 1,4-dioxane.
  - iv. M-122, M-145, and M-139: samples should be collected during boring advancement.
- d. LOU 59 (Storm Drain System Segment), the NDEP has the following comments (please see the corresponding attached figure as necessary):
  - i. General comment, the borings associated with this LOU should be located immediately adjacent to the storm drain system whenever possible.
  - ii. The table in this Section of the Appendix does not address any of the off-Site sources that were disposed of in the Beta Ditch. This is a global comment which applies to all of the applicable area-specific CSMs that are in Appendix A. NDEP considered this

- issue during the review of the document and requested additional sampling, as appropriate.
- iii. TRX should add the following analyses to the borings associated with this LOU because of the potential Stauffer discharges into this LOU: organophosphate pesticides (OPP) and organic acids. TRX should note that this should apply to all samples within this LOU (including in other Areas, if possible).
- iv. TRX should add PCB analysis to any boring located near the WAPA property.
- v. An additional boring should be located on the slim portion of the Site near the junction with the southernmost leg of LOU 59 from TIMIET.
- vi. An additional boring should be located adjacent to LOU 47 to the east near the junction with the LOU leg within the operation Mn leach plant.
- vii. An additional boring should be located adjacent to LOU 59 just north of ChemStar property and south of LOU 34W.
- e. LOU 60 (Former Acid Drain System), the NDEP has the following comments (please see the corresponding attached figure as necessary):
  - i. General comment, the borings associated with this LOU should be located directly above the former Acid Drain system whenever possible.
  - ii. General comment, for borings located above LOU 60, TRX should log the condition of the pipe, if possible, and collect a sample directly underneath the pipe. This sample may be substituted for the next proposed 10 foot interval in the Phase B SAPs, Table 2 (e.g. if the bottom of the Former Acid Drain System pipe was located at 8 fbgs, then the sample should be collected directly underneath the pipe and not at 10 fbgs). Please note that this comment additionally applies to the Phase B Area I and IV SAPs.
  - iii. TRX should add the following analyses to the borings associated with this LOU because of the potential Stauffer discharges into this LOU: OPP and organic acids. TRX should note that this should apply to all samples, all areas (if possible) for this LOU.
  - iv. SA141 should be moved west to the area where two legs of LOU 60 run parallel north of the East Diversion Ditch (west of the Mn tailings pile).
  - v. SA34 should be moved north adjacent to LOU 59 and over LOU 60.

move 5436 north to Move RSA adjacen be over Loubo 4 Couss 828 new intersection with Loubo.





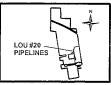
#### SAMPLE LOCATIONS FOR LOU #20, POND C-1 AND ASSOCIATED PIPING IN AREA III

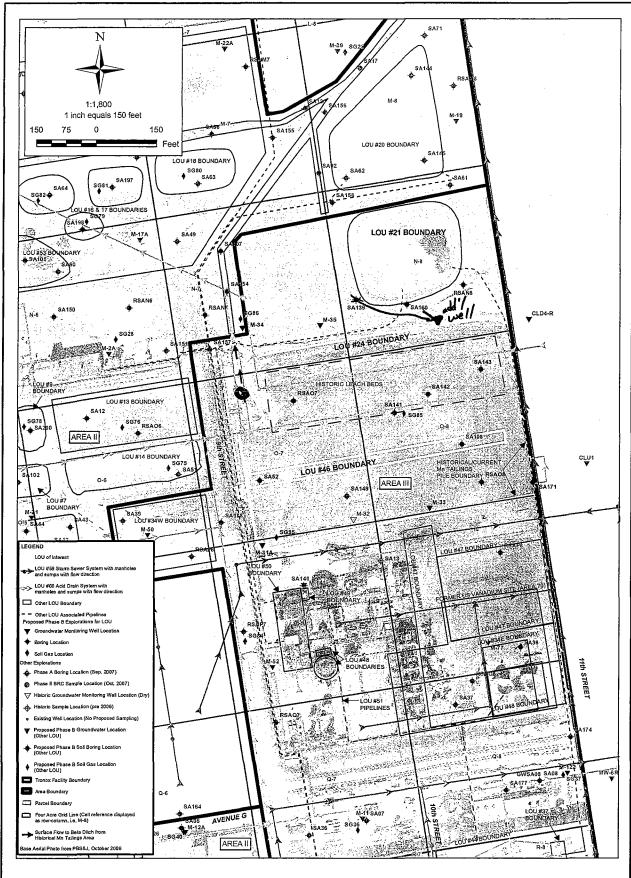
IN AREA III
Phase B Area III Source Area Investigation
Tronox Facility
Henderson, Nevada

Henderson, Nevada			
SCALE:	DATE:	PROJECT NUMBER:	
AS SHOWN	6/4/2008	04020-023-430	

ENSR CORPORATION
1220 AVENIDA ACASO
CAMARILLO, CALIFORNIA 93012
PHONE: (805) 388-3775
FAX: (805) 388-3577
WEB: HTTP://WWW.ENSR.AECOM.COM

DESIGNED BY:	
8. Ho	
DRAWN BY:	ľ
M. Scop	
CHECKED BY:	ľ
C. Schnell	
APPROVED BY:	
в но	1





SHEET NUMBER

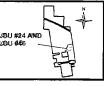
## SAMPLE LOGGATIONS FOR LOU #24 AND #46 WIN TRAILINIGS AREA AND OLD MAIN COOLING TOWER Phase Barea III Source Area Investigation

Tronox Facility

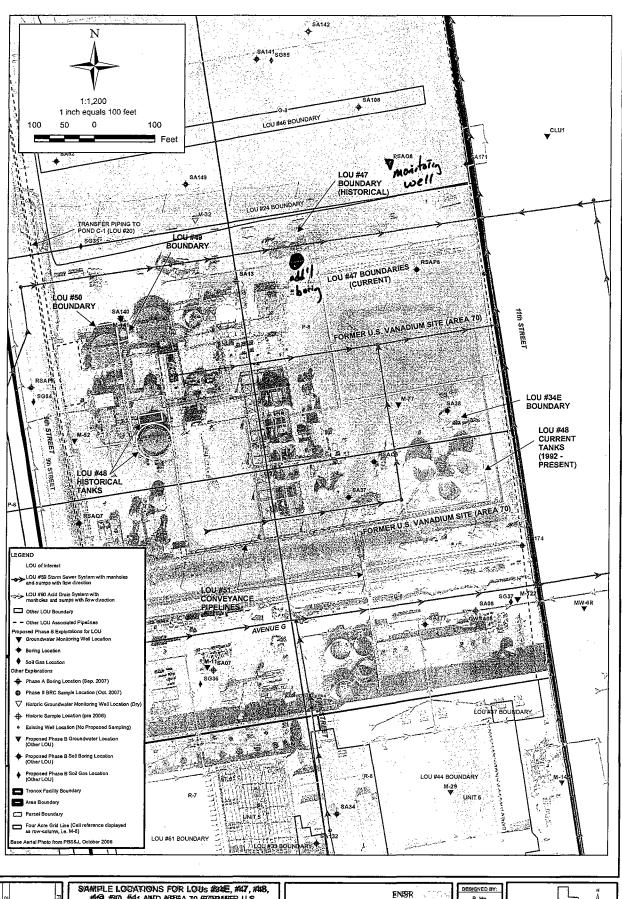
menesson, nevaca				
SCALE:	ØATE:	PROJECT NUMBER:		
ARS SEPIOWN	<b>6/4/20</b> 08	04020-023-430		

EMPSR : ... ENSR CORPORATION
4220/AVENIDA/KOAGO
6240/MARIDLO, O/ACHPORNIA 93912
PHONE: (865) 388-3775
FAX: (865) 388-3577
WEB: HTTP://WWWAY:ENSR:/AECOM.COM

DESIGNED BY:	
8HHo	L
DRAWN BY:	
М. Ѕсор	LOU #24 AND
OHECKED BY:	LOU #466
C. Schnell	<b>4</b> 91
APPROVED BY:	ا ا
B. Ho	



the thoras boring on Loubo RSAOS to monitaring well ۶. northern partion of historical



C0047 SHEET NUMBER:

# SAMPLE LOCATIONS FOR LOUS #34E, #47, #48, #49, #50, #61 AND AREA 70 (RORMER U.S.

VANADIUM SHE)
Phase B Area III Source Area Investigation
Tromox Eacility
Henderson, Nevada

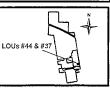
DATE: AS SHOWN 6/3/2008 04020-023-480

ENSR CORPORATION 1220/AWEMIDASACASO CAMARILLO, CALIFORNIA 98012 PHONE: (805) 388-3775 FAX: (805) 388-3577 WEB: HTTP://WWW.ZRSR.AECOM.COM DESIGNED BY OUs #34E. M. Scop LOUS#34E, #47, #48, #49, #50, #51 AIND ARIEA 70 (FORMER U.S. VANADIUM SITE) CHECKED BY.

UNIT 6 BASEMENT & FORMER SATELLITE ACCUMULATION POINT
- UNIT 6 MAINTENANCE SHOP
Phase B Area III Source Area Investigation Tronox Facility, Henderson, Nevada DATE: PROJECT NUMBER 6/4/2008 04020-023-430

ENSR CORPORATION 1220 AVENIDA ACASO CAMARILLO, CALIFORNIA 93012 PHONE: (805) 388-3775 FAX: (805) 388-3577 WEB: HTTP://WWW.ENSR.AECOM.COM

DRAWN BY: M. Scop CHECKED BY G. Hels APPROVED B



AREA II M-19 additional bosing add, tiona LOU #18 BOUNDARY 1:2,400 1 inch equals 200 feet 200 100 0 200 Feet LOU #53 BOUND bosins ▼CLD4-R LOU #24 BOUNDARY South at junction on east side of Load 7. SA142 SA12 LOU #13 BOUNDAR AREA III CLU1 LOU #34E BOUNDARY LOU #50 -BOUNDARY LOU #48 BOUNDARY P-5 and worth of chears UNIT 6 Other LOU Associated Pipelines Soil Gas Location RSAR7 11th STREET Phase A Boring Location (Sep. 2007) Phase II BRC Sample Location (Oct. 2007) AREA II Existing Well Location (No Proposed S LOU #29 BOUNDARY addil Proposed Phase B Soil Gas Location (Other LOU) Storm Sewer System Reference: Basic Water Company, 2003, Storm Drain System, Drawing R 27, January 2, 2003. Four Acre Grid Line (Cell reference displayed as row-column, i.e. M-8) Aerial Photo from PBS&J, Oc

FIGURE NUMBER:

1
SHEET NUMBER:
X

#### SAMPLE LOCATIONS FOR LOU #59 IN AREA III STORM DRAIN SYSTEM SEGMENT

Phase B Area III Source Area Investigation Tronox Facility Henderson, Nevada

Tienderson, Nevada			
SCALE:	DATE:	PROJECT NUMBER:	
AS SHOWN	6/3/2008	04020-023-430	

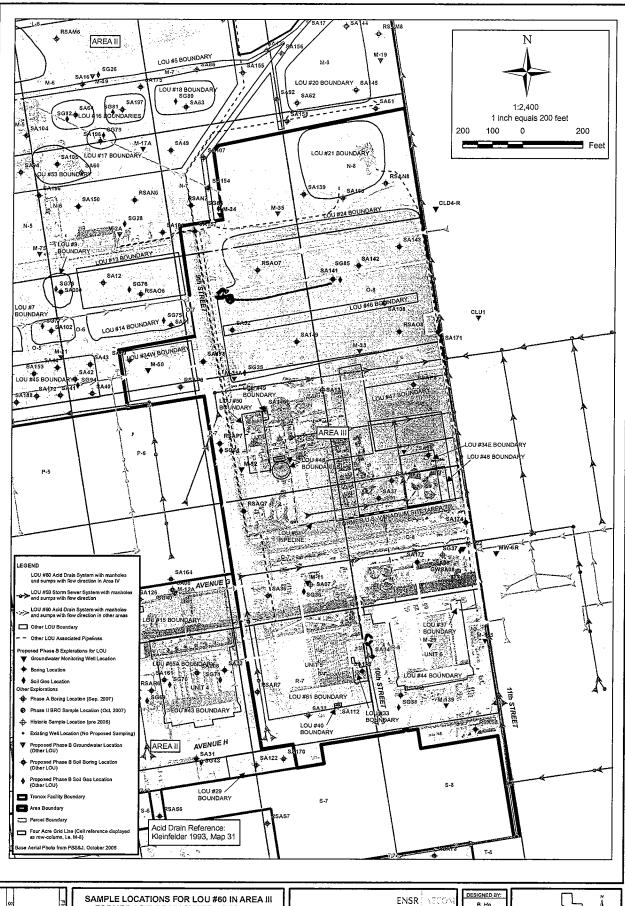
ENSR CORPORATION
1220 AVENIDA ACASO
CAMARILLO, CALIFORNIA 93012
PHONE: (805) 388-3775
FAX: (805) 388-3577
WEB: HTTP://WWW.ENSR.AECOM.COM

ENSR ACCO





· move still west to the two legs of Loubo. · move still west





### SAMPLE LOCATIONS FOR LOU #60 IN AREA III FORMER ACID DRAIN SYSTEM SEGMENT

Phase B Area III Source Area Investigation Tronox Facility Henderson, Nevada

Tichacison, revada			
SCALE:	DATE:	PROJECT NUMBER:	
AS SHOWN	6/3/2008	04020-023-430	

ENSR CORPORATION
1220 AVENIDA ACASO
CAMARILLO, CALIFORNIA 93012
PHONE: (805) 388-3775
FAX: (805) 388-3777
WEB: HTTP://WWW.ENSR.AECOM.COM



